BLEDISLOE NORTH WHARF AND FERGUSSON NORTH WHARF EXTENSION





Bledisloe North Wharf and Fergusson North Wharf Extension



Contents

FIGURES

FIGURE 1:	Proposal Location in lower Waitemata & Haurak
FIGURE 2:	Proposal Location and Local Harbour Context
FIGURE 3:	Viewpoint Map - Site Photographs


SITE PHOTOGRAPHS

View from corner of Hamer & Brigham Sreet - Panorama FoV90 (Existing) View from Princes Wharf - Panorama FoV90 (Existing) View from Princes Wharf Level 1 Viewing Deck - Panorama FoV90 (Existing) View from Princes Wharf outside Provedor - Panorama FoV90 (Existing) View from Queens Wharf - Panorama FoV90 (Existing) View from Quay Street - Panorama FoV90 (Existing) View from Sky Tower - Panorama FoV90 (Existing) View from Auckland War Memorial Museum Steps - Panorama FoV90 (Existing) View from Fred Ambler Lookout - Panorama FoV90 (Existing) View from St.Stephens Chapel - Panorama FoV90 (Existing) View from Point Resolution Steps - Panorama FoV90 (Existing) View from Point Resolution Footbridge - Panorama FoV90 (Existing) View from Tamaki Drive Pedestrian Bridge - Panorama FoV90 (Existing) View from Tamaki Drive opposite Ngapipi Road - Panorama FoV90 (Existing) View from Paritai Drive (1 of 2) - Panorama FoV90 (Existing) View from Paritai Drive (2 of 2) - Panorama FoV90 (Existing) View from Orakei Marina Lighthouse - Panorama FoV90 (Existing) View from Okahu Bay Wharf - Panorama FoV90 (Existing) View from Michael Joseph Savage Memorial - Bastion Point - Panorama FoV90 (Existing) View from North Head - Panorama FoV90 (Existing) View from Torpedo Bay Wharf - Panorama FoV90 (Existing) View from Mount Victoria - Panorama FoV90 (Existing) View from Devonport Wharf/ Esplanade Carpark - Panorama FoV90 (Existing) View from Devonport Wharf - Panorama FoV90 (Existing) View from top of Huia Street - Panorama FoV90 (Existing) View from Queens Parade Reserve - Panorama FoV90 (Existing) View from Stanley Bay Steps - Panorama FoV90 (Existing) View from Cyril Bassett VC Lookout - Panorama FoV90 (Existing) View from Sulphur Beach Reserve - Panorama FoV90 (Existing) View from Devonport Ferry - Single 50mm Frame (Existing) View from Bayswater Ferry - Single 50mm Frame (Existing) View from Devonport Ferry - Single 50mm Frame (Existing) View from Harbour Bridge - Single 50mm Frame (Existing)

ki Gulf Context







Projection: NZGD 2000 New Zealand Transverse Mercator

New Bledisloe North Wharf (BN) Fergusson North Wharf Extension (FN)

BLEDISLOE NORTH WHARF & FERGUSSON NORTH WHARF EXTENSION Proposal Location in lower Waitematā and Hauraki Gulf Context

Date: 06 December 2024 | Revision: 0 Plan prepared by Boffa Miskell Limited Project Manager: Tom.Lines@boffamiskell.co.nz | Drawn: SGa | Checked: TLi Figure 1



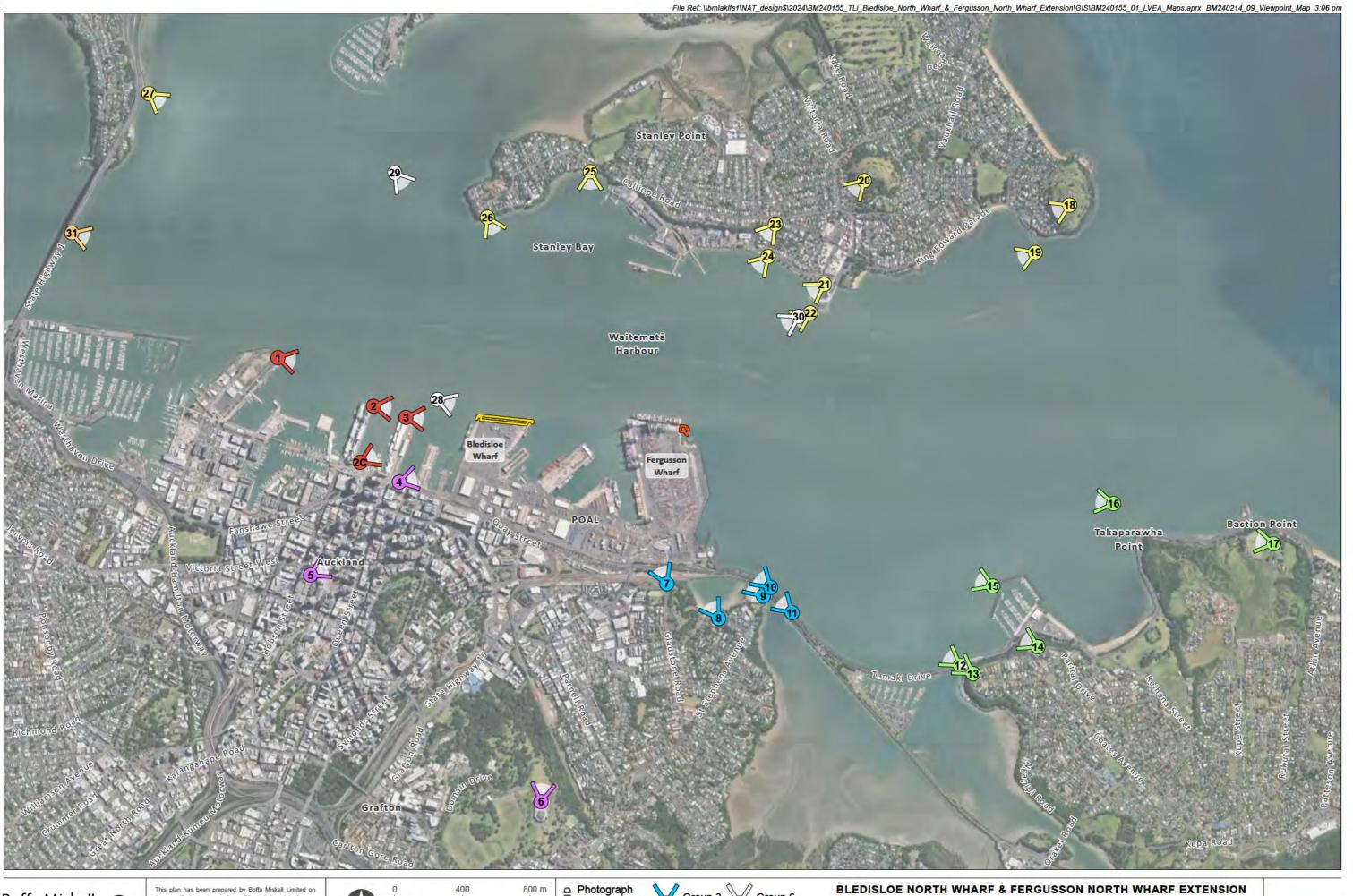
Boffa Miskell www.boffamiskell.co.nz



Projection: NZGD 2000 New Zealand Transverse Mercator

Proposal Location and Local Harbour Context

Date: 06 December 2024 | Revision: 0 Plan prepared by Boffa Miskell Limited Project Manager: Tom.Lines@boffamiskell.co.nz | Drawn: SGa | Checked: JMa Figure 2



This plan has been prepared by Boffa Miskell Limited on the specific instructions of our Client. It is solely for our Client's use in accordance with the agreed scope of work. Any use or reliance by a third party is at that party's own risk. Where information has been supplied by the Client or obtained from other external sources, it has been assumed that it is accurate. No liability or responsibility is accepted by Boffa Miskell Limited for any errors or omissions to the extent that they arise from inaccurate information provided by the Client or any external source. information provided by the Client or any external source.



Projection: NZGD 2000 New Zealand Transverse Mercator

Photograph Locations Group Group 3 🕅 Group 6 Group 1 Group 4 Group 2 Group 5

BLEDISLOE NORTH WHARF & FERGUSSON NORTH WHARF EXTENSION

Viewpoint Map Group 7 Date: 06 December 2024 | Revision: 0
 Image: New Bledisloe North Wharf (BN)
 Plan prepared by Boffa Miskell Limited

 Image: Fergusson North Wharf Extension (FN)
 Project Manager: Tom.Lines@boffamiskell.co.nz | Drawn: SGa | Checked: JMa

Figure 3



This plan has been prepared by Boffa Miskell Limited on the specific instructions of our Client. It is solely for our Client's use in accordance with the agreed scope of work. Any use or reliance by a third party is at that party's own risk. Where information has been supplied by the Client or obtained from other external sources, it has been assumed that it is accurate. No liability or responsibility is accepted by Boffa Miskell Limited for any errors or omissions to the extent that they arise from inaccurate information provided by the Client or any external source.

Date of Photography : 2:23pm 21 June 2024 NZST S

Horizontal Field of View : 90° Vertical Field of View : 30° Projection : Rectilinear Image Reading Distance @ A3 is 20 cm

View from corner of Hamer & Brigham Street

Date: 5 February 2025 Revision: 0 Plan prepared for Ports of Auckland by Boffa Miskell Limited Project Manager: tom.lines@boffamiskell.co.nz | Drawn: JMy | Checked: TLi

Data Sources: Photography - BML

Vie

Existing View

BLEDISLOE NORTH WHARF & FERGUSSON NORTH WHARF EXTENSION



Boffa Miskell www.boffamiskell.co.nz

Date of Photography : 1:49pm 21 June 2024 NZST S

Horizontal Field of View : 90° Vertical Field of View : 30° Projection : Rectilinear Image Reading Distance @ A3 is 20 cm **BLEDISLOE NORTH WHARF & FERGUSSON NORTH WHARF EXTENSION** View from Princes Wharf Level 1 Viewing Deck

> Date: 5 February 2025 Revision: 0 Plan prepared for Ports of Auckland by Boffa Miskell Limited Project Manager: tom.lines@boffamiskell.co.nz | Drawn: JMy | Checked: TLi

Data Sources: Photography - BML

Vie

Existing View

VP 2A





Date of Photography : 1:49pm 21 June 2024 NZST S

Horizontal Field of View : 90° Vertical Field of View : 30° Projection : Rectilinear Image Reading Distance @ A3 is 20 cm

Data Sources: Photography - BML

Vie

Existing View

BLEDISLOE NORTH WHARF & FERGUSSON NORTH WHARF EXTENSION

View from Princes Wharf

Date: 5 February 2025 Revision: 0 Plan prepared for Ports of Auckland by Boffa Miskell Limited Project Manager: tom.lines@boffamiskell.co.nz | Drawn: JMy | Checked: TLi

VP 2B





Date of Photography: 3:51pm 2 April 2024 NZST S

Horizontal Field of View : 90° Vertical Field of View : 30° Projection : Rectilinear Image Reading Distance @ A3 is 20 cm

Data Sources: Photography - BML

č

Vie

Existing View

BLEDISLOE NORTH WHARF & FERGUSSON NORTH WHARF EXTENSION

View from Princes Wharf

Date: 5 February 2025 Revision: 0 Plan prepared for Ports of Auckland by Boffa Miskell Limited Project Manager: tom.lines@boffamiskell.co.nz | Drawn: JMy | Checked: TLi VP 2C



Boffa Miskell www.boffamiskell.co.nz

Date of Photography : 4:50pm 17 April 2024 NZST S

Horizontal Field of View : 90° Vertical Field of View : 30° Projection : Rectilinear Image Reading Distance @ A3 is 20 cm

Data Sources: Photography - BML


Vie

Existing View

BLEDISLOE NORTH WHARF & FERGUSSON NORTH WHARF EXTENSION

View from Queens Wharf

Date: 5 February 2025 Revision: 0 Plan prepared for Ports of Auckland by Boffa Miskell Limited Project Manager: tom.lines@boffamiskell.co.nz | Drawn: JMy | Checked: TLi



This plan has been prepared by Boffa Miskell Limited on the specific instructions of our Client. It is solely for our Client's use in accordance with the agreed scope of work. Any use or reliance by a third party is at that party's own risk. Where information has been supplied by the Client or obtained from other external sources, it has been assumed that it is accurate. No liability or responsibility is accepted by Boffa Miskell Limited for any errors or omissions to the extent that they arise from inaccurate information provided by the Client or any external source.

Date of Photography : 5:00pm 17 April 2024 NZST S

Horizontal Field of View : 90° Vertical Field of View : 30° Projection : Rectilinear Image Reading Distance @ A3 is 20 cm

Data Sources: Photography - BML

č

Vie

Existing View

BLEDISLOE NORTH WHARF & FERGUSSON NORTH WHARF EXTENSION

View from Quay Street

Date: 5 February 2025 Revision: 0 Plan prepared for Ports of Auckland by Boffa Miskell Limited Project Manager: tom.lines@boffamiskell.co.nz | Drawn: JMy | Checked: TLi





Date of Photography : 1:48 pm 10 Jul;y 2024 NZST S

Horizontal Field of View : 90° Vertical Field of View : 30° Projection : Rectilinear Image Reading Distance @ A3 is 20 cm

Project Manager: tom.lines@boffamiskell.co.nz | Drawn: JMy | Checked: TLi

Data Sources: Photography - BML

ŏ

Ħ

View

Existing View

BLEDISLOE NORTH WHARF & FERGUSSON NORTH WHARF EXTENSION

View from Sky Tower Date: 5 February 2025 Revision: 0 Plan prepared for Ports of Auckland by Boffa Miskell Limited



Boffa Miskell www.boffamiskell.co.nz

Date of Photography : 11:28am 17 April 2024 NZST S

Horizontal Field of View : 90° Vertical Field of View : 30° Projection : Rectilinear Image Reading Distance @ A3 is 20 cm

Data Sources: Photography - BML


Vie

Existing View

BLEDISLOE NORTH WHARF & FERGUSSON NORTH WHARF EXTENSION

View from the Auckland War Memorial Museum Steps

Date: 5 February 2025 Revision: 0 Plan prepared for Ports of Auckland by Boffa Miskell Limited Project Manager: tom.lines@boffamiskell.co.nz | Drawn: JMy | Checked: TLi



Boffa Miskell www.boffamiskell.co.nz

Date of Photography : 11:20am 31 May 2024 NZST S

Horizontal Field of View : 90° Vertical Field of View : 30° Projection : Rectilinear Image Reading Distance @ A3 is 20 cm

Date: 5 February 2025 Revision: 0 Plan prepared for Ports of Auckland by Boffa Miskell Limited Project Manager: tom.lines@boffamiskell.co.nz | Drawn: JMy | Checked: TLi

Data Sources: Photography - BML

Vie

Existing View

BLEDISLOE NORTH WHARF & FERGUSSON NORTH WHARF EXTENSION

View from Fred Ambler Lookout



Boffa Miskell www.boffamiskell.co.nz

Date of Photography : 11:04am 17 April 2024 NZST S

Horizontal Field of View : 90° Vertical Field of View : 30° Projection : Rectilinear Image Reading Distance @ A3 is 20 cm

Date: 5 February 2025 Revision: 0 Plan prepared for Ports of Auckland by Boffa Miskell Limited Project Manager: tom.lines@boffamiskell.co.nz | Drawn: JMy | Checked: TLi

Data Sources: Photography - BML

Vie

Existing View

BLEDISLOE NORTH WHARF & FERGUSSON NORTH WHARF EXTENSION

View from St.Stephens Chapel



Boffa Miskell www.boffamiskell.co.nz

Date of Photography : 10:43am 17 April 2024 NZST

Horizontal Field of View : 90° Vertical Field of View : 30° Projection : Rectilinear Image Reading Distance @ A3 is 20 cm

Data Sources: Photography - BML

S

Vie

FileRef:BM240155_GraphicSupplement_Appendix_3_Site_Photographs_20250205.indd

Existing View

BLEDISLOE NORTH WHARF & FERGUSSON NORTH WHARF EXTENSION

View from Point Resolution Steps

Date: 5 February 2025 Revision: 0 Plan prepared for Ports of Auckland by Boffa Miskell Limited Project Manager: tom.lines@boffamiskell.co.nz | Drawn: JMy | Checked: TLi





Date of Photography : 11:37am 31 May 2024 NZST S

Horizontal Field of View : 90° Vertical Field of View : 30° Projection : Rectilinear Image Reading Distance @ A3 is 20 cm

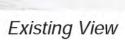
View from Point Resolution Footbridge

Date: 5 February 2025 Revision: 0 Plan prepared for Ports of Auckland by Boffa Miskell Limited Project Manager: tom.lines@boffamiskell.co.nz | Drawn: JMy | Checked: TLi

Data Sources: Photography - BML

Vie

FileRef:BM240155_GraphicSupplement_Appendix_3_Site_Photographs_20250205.indd



BLEDISLOE NORTH WHARF & FERGUSSON NORTH WHARF EXTENSION



Boffa Miskell www.boffamiskell.co.nz

Date of Photography : 10:47am 17 April 2024 NZST S

Horizontal Field of View : 90° Vertical Field of View : 30° Projection : Rectilinear Image Reading Distance @ A3 is 20 cm

View from Tamaki Drive Pedestrian Bridge

Date: 5 February 2025 Revision: 0 Plan prepared for Ports of Auckland by Boffa Miskell Limited Project Manager: tom.lines@boffamiskell.co.nz | Drawn: JMy | Checked: TLi

Data Sources: Photography - BML

Vie

Existing View

BLEDISLOE NORTH WHARF & FERGUSSON NORTH WHARF EXTENSION



This plan has been prepared by Boffa Miskell Limited on the specific instructions of our Client. It is solely for our Client's use in accordance with the agreed scope of work. Any use or reliance by a third party is at that party's own risk. Where information has been supplied by the Client or obtained from other external sources, it has been assumed that it is accurate. No liability or responsibility is accepted by Boffa Miskell Limited for any errors or omissions to the extent that they arise from inaccurate information provided by the Client or any external source.

Date of Photography : 11:46am 17 April 2024 NZST S

Horizontal Field of View : 90° Vertical Field of View : 30° Projection : Rectilinear Image Reading Distance @ A3 is 20 cm **BLEDISLOE NORTH WHARF & FERGUSSON NORTH WHARF EXTENSION** View from Tamaki Drive opposite Ngapipi Road

> Date: 5 February 2025 Revision: 0 Plan prepared for Ports of Auckland by Boffa Miskell Limited Project Manager: tom.lines@boffamiskell.co.nz | Drawn: JMy | Checked: TLi

Data Sources: Photography - BML

Vie

Existing View



Boffa Miskell www.boffamiskell.co.nz

Date of Photography :10:55am 17 April 2024 NZST S

Horizontal Field of View : 90° Vertical Field of View : 30° Projection : Rectilinear Image Reading Distance @ A3 is 20 cm

Date: 5 February 2025 Revision: 0 Plan prepared for Ports of Auckland by Boffa Miskell Limited Project Manager: tom.lines@boffamiskell.co.nz | Drawn: JMy | Checked: TLi

Data Sources: Photography - BML

Vie

Existing View

BLEDISLOE NORTH WHARF & FERGUSSON NORTH WHARF EXTENSION

View from Paritai Drive (1 of 2)



Boffa Miskell www.boffamiskell.co.nz

Date of Photography : 12:04pm 31 May 2024 NZST S

Horizontal Field of View : 90° Vertical Field of View : 30° Projection : Rectilinear Image Reading Distance @ A3 is 20 cm

Date: 5 February 2025 Revision: 0 Plan prepared for Ports of Auckland by Boffa Miskell Limited Project Manager: tom.lines@boffamiskell.co.nz | Drawn: JMy | Checked: TLi

Data Sources: Photography - BML

č

Vie

Existing View

BLEDISLOE NORTH WHARF & FERGUSSON NORTH WHARF EXTENSION

View from Paritai Drive (2 of 2)





Date of Photography : 12:34pm 17 April 2024 NZST S

Horizontal Field of View : 90° Vertical Field of View : 30° Projection : Rectilinear Image Reading Distance @ A3 is 20 cm

View from Orakei Marina Lighthouse

Date: 5 February 2025 Revision: 0 Plan prepared for Ports of Auckland by Boffa Miskell Limited Project Manager: tom.lines@boffamiskell.co.nz | Drawn: JMy | Checked: TLi

Data Sources: Photography - BML

Vie

Existing View

BLEDISLOE NORTH WHARF & FERGUSSON NORTH WHARF EXTENSION





Date of Photography : 12:21pm 31 May 2024 NZST S

Horizontal Field of View : 90° Vertical Field of View : 30° Projection : Rectilinear Image Reading Distance @ A3 is 20 cm

Data Sources: Photography - BML

č


Vie

Existing View

BLEDISLOE NORTH WHARF & FERGUSSON NORTH WHARF EXTENSION

View from Okahu Bay Wharf

Date: 5 February 2025 Revision: 0 Plan prepared for Ports of Auckland by Boffa Miskell Limited Project Manager: tom.lines@boffamiskell.co.nz | Drawn: JMy | Checked: TLi



Boffa Miskell www.boffamiskell.co.nz

Date of Photography :12:15pm 17 April 2024 NZST S

Horizontal Field of View : 90° Vertical Field of View : 30° Projection : Rectilinear Image Reading Distance @ A3 is 20 cm **BLEDISLOE NORTH WHARF & FERGUSSON NORTH WHARF EXTENSION** View from Michael Joseph Savage Memorial - Bastion Point

Data Sources: Photography - BML

č

Vie

Existing View

Date: 5 February 2025 Revision: 0 Plan prepared for Ports of Auckland by Boffa Miskell Limited Project Manager: tom.lines@boffamiskell.co.nz | Drawn: JMy | Checked: TLi



Boffa Miskell www.boffamiskell.co.nz

Date of Photography 11:58pm 17 April 2024 NZST S

Horizontal Field of View : 90° Vertical Field of View : 30° Projection : Rectilinear Image Reading Distance @ A3 is 20 cm **BLEDISLOE NORTH WHARF & FERGUSSON NORTH WHARF EXTENSION**

Data Sources: Photography - BML

Vie

Existing View

View from North Head

Date: 5 February 2025 Revision: 0 Plan prepared for Ports of Auckland by Boffa Miskell Limited Project Manager: tom.lines@boffamiskell.co.nz | Drawn: JMy | Checked: TLi





Date of Photography : 2:15pm 17 April 2024 NZST S

Horizontal Field of View : 90° Vertical Field of View : 30° Projection : Rectilinear Image Reading Distance @ A3 is 20 cm

Data Sources: Photography - BML

Vie

Existing View

BLEDISLOE NORTH WHARF & FERGUSSON NORTH WHARF EXTENSION

View from Torpedo Bay Wharf

Date: 5 February 2025 Revision: 0 Plan prepared for Ports of Auckland by Boffa Miskell Limited Project Manager: tom.lines@boffamiskell.co.nz | Drawn: JMy | Checked: TLi



Boffa Miskell www.boffamiskell.co.nz

Date of Photography : 1:30pm 17 April 2024 NZST

Horizontal Field of View : 90° Vertical Field of View : 30° Projection : Rectilinear Image Reading Distance @ A3 is 20 cm **BLEDISLOE NORTH WHARF & FERGUSSON NORTH WHARF EXTENSION**

Date: 5 February 2025 Revision: 0 Plan prepared for Ports of Auckland by Boffa Miskell Limited Project Manager: tom.lines@boffamiskell.co.nz | Drawn: JMy | Checked: TLi

Data Sources: Photography - BML

S

Vie

Existing View

View from Mount Victoria



Boffa Miskell www.boffamiskell.co.nz

Date of Photography : 10:35am 18 June 2024 NZST S

Horizontal Field of View : 90° Vertical Field of View : 30° Projection : Rectilinear Image Reading Distance @ A3 is 20 cm

View from Devonport/ Esplanade Carpark

Data Sources: Photography - BML

Vie

Existing View

BLEDISLOE NORTH WHARF & FERGUSSON NORTH WHARF EXTENSION

Date: 5 February 2025 Revision: 0 Plan prepared for Ports of Auckland by Boffa Miskell Limited Project Manager: tom.lines@boffamiskell.co.nz | Drawn: JMy | Checked: TLi





Date of Photography : 2:33pm 17 April 2024 NZST S

Horizontal Field of View : 90° Vertical Field of View : 30° Projection : Rectilinear Image Reading Distance @ A3 is 20 cm

Data Sources: Photography - BML

ŏ

Viev

Existing View

BLEDISLOE NORTH WHARF & FERGUSSON NORTH WHARF EXTENSION

View from Devonport Wharf

Date: 5 February 2025 Revision: 0 Plan prepared for Ports of Auckland by Boffa Miskell Limited Project Manager: tom.lines@boffamiskell.co.nz | Drawn: JMy | Checked: TLi



Boffa Miskell www.boffamiskell.co.nz

Date of Photography : 3:01pm 17 April 2024 NZST S

Horizontal Field of View : 90° Vertical Field of View : 30° Projection : Rectilinear Image Reading Distance @ A3 is 20 cm **BLEDISLOE NORTH WHARF & FERGUSSON NORTH WHARF EXTENSION**

Data Sources: Photography - BML

Vie

Existing View

View from top of Huia Street

Date: 5 February 2025 Revision: 0 Plan prepared for Ports of Auckland by Boffa Miskell Limited Project Manager: tom.lines@boffamiskell.co.nz | Drawn: JMy | Checked: TLi





Date of Photography : 2:48pm 17 April 2024 NZST S

Horizontal Field of View : 90° Vertical Field of View : 30° Projection : Rectilinear Image Reading Distance @ A3 is 20 cm

Data Sources: Photography - BML

Vie

Existing View

BLEDISLOE NORTH WHARF & FERGUSSON NORTH WHARF EXTENSION

View from Queens Parade Reserve

Date: 5 February 2025 Revision: 0 Plan prepared for Ports of Auckland by Boffa Miskell Limited Project Manager: tom.lines@boffamiskell.co.nz | Drawn: JMy | Checked: TLi



Boffa Miskell www.boffamiskell.co.nz

Date of Photography : 3:12pm 17 April 2024 NZST S

Horizontal Field of View : 90° Vertical Field of View : 30° Projection : Rectilinear Image Reading Distance @ A3 is 20 cm

Data Sources: Photography - BML

Vie

Existing View

BLEDISLOE NORTH WHARF & FERGUSSON NORTH WHARF EXTENSION

View from Stanley Bay Steps

Date: 5 February 2025 Revision: 0 Plan prepared for Ports of Auckland by Boffa Miskell Limited Project Manager: tom.lines@boffamiskell.co.nz | Drawn: JMy | Checked: TLi





Date of Photography : 3:24pm 17 April 2024 NZST S

Horizontal Field of View : 90° Vertical Field of View : 30° Projection : Rectilinear Image Reading Distance @ A3 is 20 cm

Data Sources: Photography - BML

Vie

Existing View

BLEDISLOE NORTH WHARF & FERGUSSON NORTH WHARF EXTENSION

View from Cyril Bassett VC Lookout

Date: 5 February 2025 Revision: 0 Plan prepared for Ports of Auckland by Boffa Miskell Limited Project Manager: tom.lines@boffamiskell.co.nz | Drawn: JMy | Checked: TLi



Boffa Miskell www.boffamiskell.co.nz

Date of Photography : 11:06am 18 June 2024 NZST S

Horizontal Field of View : 90° Vertical Field of View : 30° Projection : Rectilinear Image Reading Distance @ A3 is 20 cm

Data Sources: Photography - BML

Vie

Existing View

BLEDISLOE NORTH WHARF & FERGUSSON NORTH WHARF EXTENSION

View from Sulphur Beach Reserve

Date: 5 February 2025 Revision: 0 Plan prepared for Ports of Auckland by Boffa Miskell Limited Project Manager: tom.lines@boffamiskell.co.nz | Drawn: JMy | Checked: TLi





Date of Photography : 11:06am 18 June 2024 NZST S

Horizontal Field of View : 90° Vertical Field of View : 30° Projection : Rectilinear Image Reading Distance @ A3 is 20 cm

Date: 5 February 2025 Revision: 0 Plan prepared for Ports of Auckland by Boffa Miskell Limited Project Manager: tom.lines@boffamiskell.co.nz | Drawn: JMy | Checked: TLi

Data Sources: Photography - BML

ŏ

Vie

Existing View

BLEDISLOE NORTH WHARF & FERGUSSON NORTH WHARF EXTENSION

View from Devonport Ferry



This plan has been prepared by Boffa Miskell Limited on the specific instructions of our Client. It is solely for our Client's use in accordance with the agreed scope of work. Any use or reliance by a third party is at that party's own risk. Where information has been supplied by the Client or obtained from other external sources, it has been assumed that it is accurate. No liability or responsibility is accepted by Boffa Miskell Limited for any errors or omissions to the extent that they arise from inaccurate information provided by the Client or any external source.

Date of Photography : 12:19pm 21 June 2024 NZST

Horizontal Field of View : 40° Vertical Field of View : 25° Projection : NA Image Reading Distance @ A3 is 50 cm

Date: 5 February 2025 Revision: 0 Plan prepared for Ports of Auckland by Boffa Miskell Limited Project Manager: tom.lines@boffamiskell.co.nz | Drawn: JMy | Checked: TLi

Data Sources: Photography - BML

S

Vie

BLEDISLOE NORTH WHARF & FERGUSSON NORTH WHARF EXTENSION

View from Bayswater Ferry



This plan has been prepared by Boffa Miskell Limited on the specific instructions of our Client. It is solely for our Client's use in accordance with the agreed scope of work. Any use or reliance by a third party is at that party's own risk. Where information has been supplied by the Client or obtained from other external sources, it has been assumed that it is accurate. No liability or responsibility is accepted by Boffa Miskell Limited for any errors or omissions to the extent that they arise from inaccurate information provided by the Client or any external source.

Date of Photography : 1:16pm 21 June 2024 NZST

Horizontal Field of View : 40° Vertical Field of View : 25° Projection : NA Image Reading Distance @ A3 is 50 cm

Date: 5 February 2025 Revision: 0 Plan prepared for Ports of Auckland by Boffa Miskell Limited Project Manager: tom.lines@boffamiskell.co.nz | Drawn: JMy | Checked: TLi

Data Sources: Photography - BML

S

č

Vie

BLEDISLOE NORTH WHARF & FERGUSSON NORTH WHARF EXTENSION

View from Devonport Ferry



This plan has been prepared by Boffa Miskell Limited on the specific instructions of our Client. It is solely for our Client's use in accordance with the agreed scope of work. Any use or reliance by a third party is at that party's own risk. Where information has been supplied by the Client or obtained from other external sources, it has been assumed that it is accurate. No liability or responsibility is accepted by Boffa Miskell Limited for any errors or omissions to the extent that they arise from inaccurate information provided by the Client or any external source.

Date of Photography :4:10pm 17 April 2024 NZST

Horizontal Field of View : 40° Vertical Field of View : 25° Projection : NA Image Reading Distance @ A3 is 50 cm

Data Sources: Photography - BML

S

č

Vie

Date: 5 February 2025 Revision: 0 Plan prepared for Ports of Auckland by Boffa Miskell Limited Project Manager: tom.lines@boffamiskell.co.nz | Drawn: JMy | Checked: TLi

BLEDISLOE NORTH WHARF & FERGUSSON NORTH WHARF EXTENSION

View from Harbour Bridge