
BLEDISLOE NORTH WHARF AND FERGUSSON NORTH WHARF EXTENSION





Bledisloe North Wharf and Fergusson North Wharf Extension



Contents

FIGURES

FIGURE 1: Viewpoint Map - Visual Simulations

VISUAL SIMULATIONS

VS 1A:	View from corner of Hamer & Brigham Sreet - E vessel on BN & FN)
VS 1B:	View from corner of Hamer & Brigham Sreet - E ship on BN and Multi Cargo vessel on FN)
VS 1C:	View from corner of Hamer & Brigham Sreet - E on BN and Multi Cargo vessel on FN)
VS 2A:	View from Princes Wharf - Existing and Propose
VS 2B:	View from Princes Wharf - Existing and Propose Multi Cargo vessel on FN)
VS 2C:	View from Princes Wharf - Existing and Propose Cargo vessel on FN)
VS 3A:	View from Queens Wharf - Panorama FoV90 Ex
	on BN & FN)
VS 3B:	View from Queens Wharf - Existing and Propose Multi Cargo vessel on FN)
VS 3C:	View from Queens Wharf - Existing and Propose Cargo vessel on FN)
VS 5A:	View from Sky Tower - Existing and Proposed P
VS 5B:	View from Sky Tower - Existing and Proposed P Cargo vessel on FN)
VS 5C:	View from Sky Tower - Existing and Proposed P vessel on FN)
VS 7A:	View from Fred Ambler Lookout - Existing and P FN)
VS 7B:	View from Fred Ambler Lookout - Existing and P and Multi Cargo vessel on FN)
VS 7C:	View from Fred Ambler Lookout - Existing and P Multi Cargo vessel on FN)

Existing and Proposed Single Frame FoV40 (without Existing and Proposed Panorama FoV90 (with Cruise Existing and Proposed Panorama FoV90 (with RORO

ed Panorama FoV90 (without vessel on BN & FN) ed Panorama FoV90 (with Cruise ship on BN and


ed Panorama FoV90 (with RORO on BN and Multi

Existing and Proposed Panorama (without vessel sed Panorama FoV90 (with Cruise ship on BN and sed Panorama FoV90 (with RORO on BN and Multi

Panorama FoV90 (without vessel on BN & FN) Panorama FoV90 (with Cruise ship on BN and Multi Panorama FoV90 (with RORO on BN and Multi Cargo

Proposed Panorama FoV90 (without vessel on BN & Proposed Panorama FoV90 (with Cruise ship on BN Proposed Panorama FoV90 (with RORO on BN and

Bledisloe North Wharf and Fergusson North Wharf Extension



VISUAL SIMULATIONS CONTINUED

VS 10A:	View from Point Resolution Footbridge - Existing BN & FN)
VS 10B:	View from Point Resolution Footbridge - Existing on BN and Multi Cargo vessel on FN)
VS 10C:	View from Point Resolution Footbridge - Existing and Multi Cargo vessel on FN)
VS 14A:	View from Paritai Drive (2 of 2) - Existing and Pr FN)
VS 14B:	View from Paritai Drive (2 of 2) - Existing and Prand Multi Cargo vessel on FN)
VS 14C:	View from Paritai Drive (2 of 2) - Existing and Pr Multi Cargo vessel on FN)
VS 16A:	View from Okahu Bay Wharf - Existing and Prop
VS 16B:	View from Okahu Bay Wharf - Existing and Prop Multi Cargo vessel on FN)
VS 16C:	View from Okahu Bay Wharf - Existing and Prop Cargo vessel on FN)
VS 20A:	View from Mount Victoria - Existing and Propose
VS 20B:	View from Mount Victoria - Existing and Propose
V(0.000)	Multi Cargo vessel on FN)
VS 20C:	View from Mount Victoria - Existing and Propose Cargo vessel on FN)
VS 21A:	View from Devonport Wharf/ Esplanade Carpark vessel on BN & FN)
VS 21B:	View from Devonport Wharf/ Esplanade Carpark Cruise ship on BN and Multi Cargo vessel on FN
VS 21C:	View from Devonport Wharf/ Esplanade Carpark RORO on BN and Multi Cargo vessel on FN)
VS 26A:	View from Cyril Bassett VC Lookout - Existing ar BN & FN)
VS 26B:	View from Cyril Bassett VC Lookout - Existing an BN and Multi Cargo vessel on FN)
VS 26C:	View from Cyril Bassett VC Lookout - Existing an and Multi Cargo vessel on FN)

ng and Proposed Panorama FoV90 (without vessel on ng and Proposed Panorama FoV90 (with Cruise ship ng and Proposed Panorama FoV90 (with RORO on BN

Proposed Panorama FoV90 (without vessel on BN & Proposed Panorama FoV90 (with Cruise ship on BN Proposed Panorama FoV90 (with RORO on BN and

posed Panorama FoV90 (without vessel on BN & FN) posed Panorama FoV90 (with Cruise ship on BN and posed Panorama FoV90 (with RORO on BN and Multi

ed Panorama FoV90 (without vessel on BN & FN)


ed Panorama FoV90 (with Cruise ship on BN and

ed Panorama FoV90 (with RORO on BN and Multi

k - Existing and Proposed Panorama FoV90 (without
k - Existing and Proposed Panorama FoV90 (with
N)
k - Existing and Proposed Panorama FoV90 (with

and Proposed Panorama FoV90 (without vessel on and Proposed Panorama FoV90 (with Cruise ship on and Proposed Panorama FoV90 (with RORO on BN

Bledisloe North Wharf and Fergusson North Wharf Extension



Contents

VISUAL SIMULATIONS CONTINUED

VS 27A:	View from Sulphur Beach Reserve - Existing and BN & FN)
/S 27B:	View from Sulphur Beach Reserve - Existing and BN and Multi Cargo vessel on FN)
VS 27C:	View from Sulphur Beach Reserve - Existing and Multi Cargo vessel on FN)
VS 29A:	View from Bayswater Ferry - Existing Single Fra
VS 29A:	View from Bayswater Ferry - Proposed Single Fi
VS 29B:	View from Bayswater Ferry - Proposed Single Fr vessel on FN)
/S 29C:	View from Bayswater Ferry - Proposed Single Fr vessel on FN)
VS 30A:	View from Devonport Ferry - Existing Single Fran
VS 30B:	View from Devonport Ferry - Proposed Single Fr
/S 30C:	View from Devonport Ferry - Proposed Single Fr vessel on FN)
/S 30D:	View from Devonport Ferry - Proposed Single Fr vessel on FN)

nd Proposed Single Frame FoV40 (without vessel on

nd Proposed Panorama FoV90 (with Cruise ship on

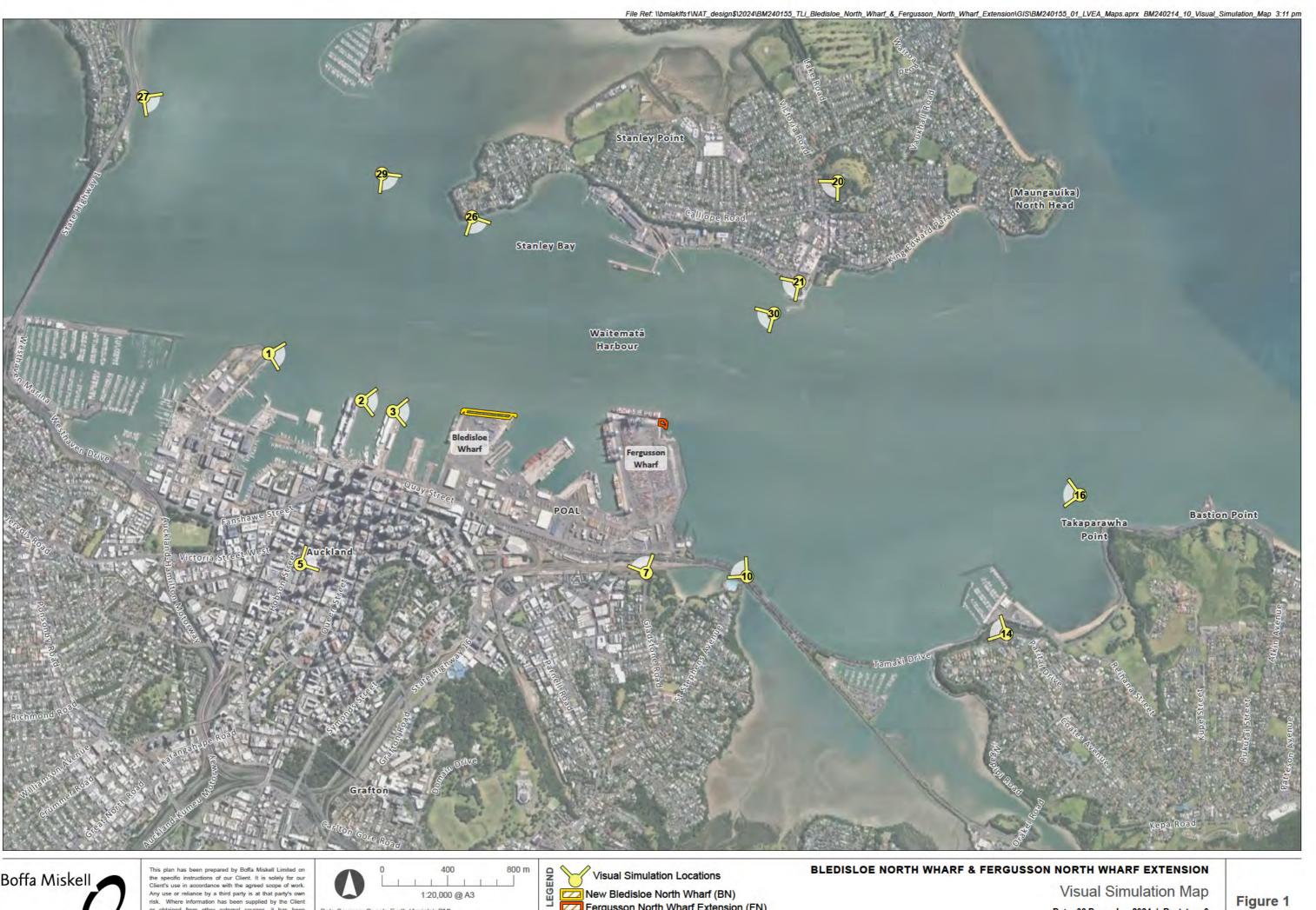
nd Proposed Panorama FoV90 (with RORO on BN and

ame FoV40 (without vessel on BN & FN) Frame FoV40 (without vessel on BN & FN) Frame FoV40 (with Cruise ship on BN and Multi Cargo

Frame FoV40 (with RORO on BN and Multi Cargo

ame FoV40 (without vessel on BN & FN) Frame FoV40 (without vessel on BN & FN) Frame FoV40 (with Cruise ship on BN and Multi Cargo

Frame FoV40 (with RORO on BN and Multi Cargo



Boffa Miskell www.boffamiskell.co.nz

This plan has been prepared by Boffa Miskell Limited on the specific instructions of our Client. It is solely for our Client's use in accordance with the agreed scope of work. Any use or reliance by a third party is at that party's own risk. Where information has been supplied by the Client or obtained from other external sources, it has been assumed that it is accurate. No liability or responsibility is accepted by Boffa Miskell Limited for any errors or omissions to the extent that they arise from inaccurate information provided by the Client or any external source. information provided by the Client or any external source.



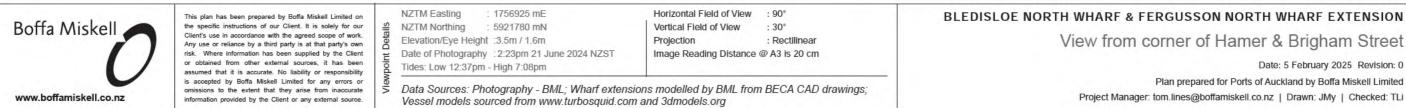
Projection: NZGD 2000 New Zealand Transverse Mercator

Visual Simulation Map Date: 06 December 2024 | Revision: 0 Plan prepared by Boffa Miskell Limited Project Manager: Tom.Lines@boffamiskell.co.nz | Drawn: SGa | Checked: TLi

Figure 1









Existing View

Proposed View (without vessel on Bledisloe North Wharf & Fergusson North Wharf)

View from corner of Hamer & Brigham Street

Date: 5 February 2025 Revision: 0 Plan prepared for Ports of Auckland by Boffa Miskell Limited Project Manager: tom.lines@boffamiskell.co.nz | Drawn: JMy | Checked: TLi VS 1A





Note: - Cruise: Quantum of the Seas - Multi Cargo: "New Panamax' CMA-CGM-VELA

Proposed View (with Cruise Ship on Bledisloe North Wharf and Multi Cargo Vessel on Fergusson North Wharf)

NZTM Easting 1756925 mE Horizontal Field of View : 90° **BLEDISLOE NORTH WHARF & FERGUSSON NORTH WHARF EXTENSION** This plan has been prepared by Boffa Miskell Limited on Boffa Miskell the specific instructions of our Client. It is solely for our NZTM Northing : 5921780 mN Vertical Field of View : 30° the specific instructions of our Client, it is solely for our Client's use in accordance with the agreed scope of work. Any use or reliance by a third party is at that party's own risk. Where information has been supplied by the Client or obtained from other external sources, it has been assumed that it is accurate. No liability or responsibility View from corner of Hamer & Brigham Street Elevation/Eye Height :3.5m / 1.6m Projection : Rectilinear Date of Photography : 2:23pm 21 June 2024 NZST Image Reading Distance @ A3 is 20 cm Date: 5 February 2025 Revision: 0 Tides: Low 12:37pm - High 7:08pm s accepted by Boffa Miskell Limited for any errors or omissions to the extent that they arise from inaccurate Plan prepared for Ports of Auckland by Boffa Miskell Limited Data Sources: Photography - BML; Wharf extensions modelled by BML from BECA CAD drawings; Ni€ www.boffamiskell.co.nz Project Manager: tom.lines@boffamiskell.co.nz | Drawn: JMy | Checked: TLi information provided by the Client or any external source. Vessel models sourced from www.turbosquid.com and 3dmodels.org



Existing View

VS 1B





Note: - RORO: Willenius Wilhelmsen Tonsberg - Multi Cargo: "New Panamax' CMA-CGM-VELA

Proposed View (with RORO on Bledisloe North Wharf and Multi Cargo Vessel on Fergusson North Wharf)

NZTM Easting 1756925 mE Horizontal Field of View : 90° **BLEDISLOE NORTH WHARF & FERGUSSON NORTH WHARF EXTENSION** This plan has been prepared by Boffa Miskell Limited on Boffa Miskell the specific instructions of our Client. It is solely for our NZTM Northing : 5921780 mN Vertical Field of View : 30° the specific instructions of our Client, it is solely for our Client's use in accordance with the agreed scope of work. Any use or reliance by a third party is at that party's own risk. Where information has been supplied by the Client or obtained from other external sources, it has been assumed that it is accurate. No liability or responsibility View from corner of Hamer & Brigham Street Elevation/Eye Height :3.5m / 1.6m Projection : Rectilinear Date of Photography : 2:23pm 21 June 2024 NZST Image Reading Distance @ A3 is 20 cm Date: 5 February 2025 Revision: 0 Tides: Low 12:37pm - High 7:08pm s accepted by Boffa Miskell Limited for any errors or omissions to the extent that they arise from inaccurate Plan prepared for Ports of Auckland by Boffa Miskell Limited Data Sources: Photography - BML; Wharf extensions modelled by BML from BECA CAD drawings; Ni€ www.boffamiskell.co.nz Project Manager: tom.lines@boffamiskell.co.nz | Drawn: JMy | Checked: TLi information provided by the Client or any external source. Vessel models sourced from www.turbosquid.com and 3dmodels.org



Existing View

VS 1C





Horizontal Field of View NZTM Easting 1757489 mE : 90° **BLEDISLOE NORTH WHARF & FERGUSSON NORTH WHARF EXTENSION** This plan has been prepared by Boffa Miskell Limited on Boffa Miskell the specific instructions of our Client. It is solely for our NZTM Northing : 5921494 mN Vertical Field of View : 30° the specific instructions of our Client. It is solely for our Client's use in accordance with the agreed scope of work. Any use or reliance by a third party is at that party's own risk. Where information has been supplied by the Client or obtained from other external sources, it has been assumed that it is accurate. No liability or responsibility is accepted by Boffa Miskell Limited for any errors or omissions to the extent that they arise from inaccurate information provided by the Client or any external course. Elevation/Eye Height :3.62m / 1.6m View from Princes Wharf Projection : Rectilinear Date of Photography : 1:49pm 21 June 2024 NZST Image Reading Distance @ A3 is 20 cm Date: 5 February 2025 Revision: 0 Tides: Low 12:37pm - High 7:08pm Plan prepared for Ports of Auckland by Boffa Miskell Limited Vie Data Sources: Photography - BML; Wharf extensions modelled by BML from BECA CAD drawings; www.boffamiskell.co.nz Project Manager: tom.lines@boffamiskell.co.nz | Drawn: JMy | Checked: TLi information provided by the Client or any external source. Vessel models sourced from www.turbosquid.com and 3dmodels.org

Existing View

Proposed View (without vessel on Bledisloe North Wharf & Fergusson North Wharf)







- Cruise: Quantum of the Seas Note:

- Multi Cargo: "New Panamax' CMA-CGM-VELA

Proposed View (with Cruise Ship on Bledisloe North Wharf and Multi Cargo Vessel on Fergusson North Wharf)

NZTM Easting 1757489 mE Horizontal Field of View · 90° **BLEDISLOE NORTH WHARF & FERGUSSON NORTH WHARF EXTENSION** This plan has been prepared by Boffa Miskell Limited on Boffa Miskell NZTM Northing the specific instructions of our Client. It is solely for our : 5921494 mN Vertical Field of View : 30° Client's use in accordance with the agreed scope of work. Any use or reliance by a third party is at that party's own risk. Where information has been supplied by the Client or obtained from other external sources, it has been assumed that it is accurate. No liability or responsibility Elevation/Eye Height :3.62m / 1.6m View from Princes Wharf Projection : Rectilinear Date of Photography : 1:49pm 21 June 2024 NZST Image Reading Distance @ A3 is 20 cm Date: 5 February 2025 Revision: 0 Tides: Low 12:37pm - High 7:08pm is accepted by Boffa Miskell Limited for any errors or omissions to the extent that they arise from inaccurate Plan prepared for Ports of Auckland by Boffa Miskell Limited Data Sources: Photography - BML; Wharf extensions modelled by BML from BECA CAD drawings; N www.boffamiskell.co.nz Project Manager: tom.lines@boffamiskell.co.nz | Drawn: JMy | Checked: TLi information provided by the Client or any external source. Vessel models sourced from www.turbosquid.com and 3dmodels.org

Existing View

VS 2A-B





Note: - RORO: Willenius Wilhelmsen Tonsberg - Multi Cargo: "New Panamax' CMA-CGM-VELA

Proposed View (with RORO on Bledisloe North Wharf and Multi Cargo Vessel on Fergusson North Wharf)

NZTM Easting 1757489 mE Horizontal Field of View · 90° **BLEDISLOE NORTH WHARF & FERGUSSON NORTH WHARF EXTENSION** This plan has been prepared by Boffa Miskell Limited on Boffa Miskell NZTM Northing the specific instructions of our Client. It is solely for our : 5921494 mN Vertical Field of View : 30° the specific instructions of our Client, it is solely for our Client's use in accordance with the agreed scope of work. Any use or reliance by a third party is at that party's own risk. Where information has been supplied by the Client or obtained from other external sources, it has been assumed that it is accurate. No liability or responsibility Elevation/Eye Height :3.62m / 1.6m View from Princes Wharf Projection : Rectilinear Date of Photography : 1:49pm 21 June 2024 NZST Image Reading Distance @ A3 is 20 cm Date: 5 February 2025 Revision: 0 Tides: Low 12:37pm - High 7:08pm is accepted by Boffa Miskell Limited for any errors or omissions to the extent that they arise from inaccurate Plan prepared for Ports of Auckland by Boffa Miskell Limited Vie Data Sources: Photography - BML; Wharf extensions modelled by BML from BECA CAD drawings; www.boffamiskell.co.nz Project Manager: tom.lines@boffamiskell.co.nz | Drawn: JMy | Checked: TLi information provided by the Client or any external source.

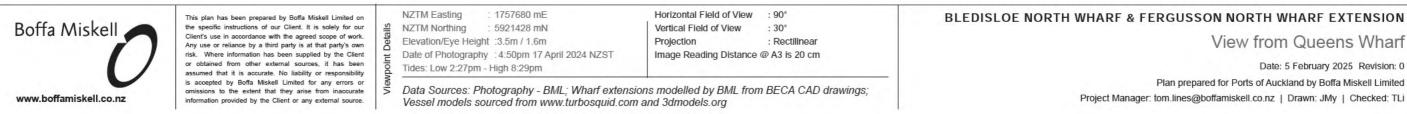
Vessel models sourced from www.turbosquid.com and 3dmodels.org

Existing View









FileRef:BM240155_GraphicSupplement_Appendix_4_Visual_Simulations_20250205.indd

Existing View

Proposed View (without vessel on Bledisloe North Wharf & Fergusson North Wharf)

View from Queens Wharf

Date: 5 February 2025 Revision: 0 Plan prepared for Ports of Auckland by Boffa Miskell Limited Project Manager: tom.lines@boffamiskell.co.nz | Drawn: JMy | Checked: TLi VS 3A





Note: - Cruise: Quantum of the Seas

- Multi Cargo: "New Panamax' CMA-CGM-VELA

Proposed View (with Cruise Ship on Bledisloe North Wharf and Multi Cargo Vessel on Fergusson North Wharf)

NZTM Easting 1757680 mE Horizontal Field of View : 90° This plan has been prepared by Boffa Miskell Limited on the specific instructions of our Client. It is solely for our **BLEDISLOE NORTH WHARF & FERGUSSON NORTH WHARF EXTENSION** Boffa Miskell NZTM Northing : 5921428 mN Vertical Field of View : 30° the specific instructions of our Client. It is solely for our Client's use in accordance with the agreed scope of work. Any use or reliance by a third party is at that party's own risk. Where information has been supplied by the Client or obtained from other external sources, it has been assumed that it is accurate. No liability or responsibility is accepted by Boffa Miskel Limited for any errors or omissions to the extent that they arise from inaccurate informative arms in the Olicate arms actional entern and the Olicate arms and the parts of the source arms of the other than the other than the source arms of the other than the source arms of the source arms of the source assumed that the Olicate arms of the source arms o Elevation/Eye Height :3.5m / 1.6m View from Queens Wharf Projection : Rectilinear Date of Photography :4:50pm 17 April 2024 NZST Image Reading Distance @ A3 is 20 cm Date: 5 February 2025 Revision: 0 Tides: Low 2:27pm - High 8:29pm Plan prepared for Ports of Auckland by Boffa Miskell Limited Data Sources: Photography - BML; Wharf extensions modelled by BML from BECA CAD drawings; Ni€ www.boffamiskell.co.nz Project Manager: tom.lines@boffamiskell.co.nz | Drawn: JMy | Checked: TLi information provided by the Client or any external source. Vessel models sourced from www.turbosquid.com and 3dmodels.org

FileRef:BM240155_GraphicSupplement_Appendix_4_Visual_Simulations_20250205.indd

Existing View

VS 3B





Note: - RORO: Willenius Wilhelmsen Tonsberg - Multi Cargo: "New Panamax' CMA-CGM-VELA

CGM-VELA Proposed

NZTM Easting 1757680 mE Horizontal Field of View : 90° This plan has been prepared by Boffa Miskell Limited on the specific instructions of our Client. It is solely for our Boffa Miskell NZTM Northing : 5921428 mN Vertical Field of View : 30° the specific instructions of our Client. It is solely for our Client's use in accordance with the agreed scope of work. Any use or reliance by a third party is at that party's own risk. Where information has been supplied by the Client or obtained from other external sources, it has been assumed that it is accurate. No liability or responsibility is accepted by Boffa Miskel Limited for any errors or omissions to the extent that they arise from inaccurate informative arms in the Olicate arms actional entern and the Olicate arms and the parts of the source arms of the other than the other than the source arms of the other than the source arms of the source arms of the source assumed that the Olicate arms of the source arms o Elevation/Eye Height :3.5m / 1.6m Projection : Rectilinear Date of Photography :4:50pm 17 April 2024 NZST Image Reading Distance @ A3 is 20 cm Tides: Low 2:27pm - High 8:29pm Data Sources: Photography - BML; Wharf extensions modelled by BML from BECA CAD drawings; Ni€ www.boffamiskell.co.nz information provided by the Client or any external source. Vessel models sourced from www.turbosquid.com and 3dmodels.org

Date: 5 February 2025 Revision: 0 Plan prepared for Ports of Auckland by Boffa Miskell Limited Project Manager: tom.lines@boffamiskell.co.nz | Drawn: JMy | Checked: TLi


FileRef:BM240155_GraphicSupplement_Appendix_4_Visual_Simulations_20250205.indd

Existing View

Proposed View (with RORO on Bledisloe North Wharf and Multi Cargo Vessel on Fergusson North Wharf)

BLEDISLOE NORTH WHARF & FERGUSSON NORTH WHARF EXTENSION View from Queens Wharf

VS 3C





Boffa Miskell www.boffamiskell.co.nz

This plan has been prepared by Boffa Miskell Limited on the specific instructions of our Client. It is solely for our Client's use in accordance with the agreed scope of work. Any use or reliance by a third party is at that party's own risk. Where information has been supplied by the Client or obtained from other external sources, it has been assumed that it is accurate. No liability or responsibility is accepted by Boffa Miskell Limited for any errors or omissions to the extent that they arise from inaccurate information provided by the Client or any external source information provided by the Client or any external source.

Vie

NZTM Easting 1757117 mE NZTM Northing : 5920497 mN Elevation/Eye Height : 213m / 1.6m Date of Photography : 1:48pm 10 July 2024 NZST Tides: High 10:28pm - Low 4:16pm

Horizontal Field of View : 90° Vertical Field of View : 30° Projection : Rectilinear Image Reading Distance @ A3 is 20 cm

Data Sources: Photography - BML; Wharf extensions modelled by BML from BECA CAD drawings; Vessel models sourced from www.turbosquid.com and 3dmodels.org


Existing View

Proposed View (without vessel on Bledisloe North Wharf & Fergusson North Wharf)

BLEDISLOE NORTH WHARF & FERGUSSON NORTH WHARF EXTENSION

View from Sky Tower Date: 5 February 2025 Revision: 0 Plan prepared for Ports of Auckland by Boffa Miskell Limited Project Manager: tom.lines@boffamiskell.co.nz | Drawn: JMy | Checked: TLi

VS 5A





Note: - Cruise: Quantum of the Seas - Multi Cargo: "New Panamax' CMA-CGM-VELA

Proposed View (with Cruise Ship on Bledisloe North Wharf and Multi Cargo Vessel on Fergusson North Wharf)

Boffa Miskell www.boffamiskell.co.nz

This plan has been prepared by Boffa Miskell Limited on the specific instructions of our Client. It is solely for our the specific instructions of our Client. It is solely for our Client's use in accordance with the agreed scope of work. Any use or reliance by a third party is at that party's own risk. Where information has been supplied by the Client or obtained from other external sources, it has been assumed that it is accurate. No liability or responsibility is accepted by Boffa Miskel Limited for any errors or omissions to the extent that they arise from inaccurate informative arms in the Olicate arms actional errors and and the Olicate arms and the parts of the superinformation provided by the Client or any external source.

NZTM Easting 1757117 mE NZTM Northing : 5920497 mN Elevation/Eye Height : 213m / 1.6m Date of Photography : 1:48pm 10 July 2024 NZST Tides: High 10:28pm - Low 4:16pm

Vie

Horizontal Field of View : 90° Vertical Field of View : 30° Projection : Rectilinear Image Reading Distance @ A3 is 20 cm


Data Sources: Photography - BML; Wharf extensions modelled by BML from BECA CAD drawings; Vessel models sourced from www.turbosquid.com and 3dmodels.org

Existing View

BLEDISLOE NORTH WHARF & FERGUSSON NORTH WHARF EXTENSION

View from Sky Tower Date: 5 February 2025 Revision: 0 Plan prepared for Ports of Auckland by Boffa Miskell Limited Project Manager: tom.lines@boffamiskell.co.nz | Drawn: JMy | Checked: TLi

VS 5B





- RORO: Willenius Wilhelmsen Tonsberg Note: - Multi Cargo: "New Panamax' CMA-CGM-VELA

Proposed View (with RORO on Bledisloe North Wharf and Multi Cargo Vessel on Fergusson North Wharf)

Boffa Miskell www.boffamiskell.co.nz

This plan has been prepared by Boffa Miskell Limited on the specific instructions of our Client. It is solely for our the specific instructions of our Client. It is solely for our Client's use in accordance with the agreed scope of work. Any use or reliance by a third party is at that party's own risk. Where information has been supplied by the Client or obtained from other external sources, it has been assumed that it is accurate. No liability or responsibility is accepted by Boffa Miskel Limited for any errors or omissions to the extent that they arise from inaccurate informative arms in the Olicate arms actional errors and and the Olicate arms and the parts of the superinformation provided by the Client or any external source.

NZTM Easting 1757117 mE NZTM Northing : 5920497 mN Elevation/Eye Height : 213m / 1.6m Date of Photography : 1:48pm 10 July 2024 NZST Tides: High 10:28pm - Low 4:16pm

Vie

Horizontal Field of View : 90° Vertical Field of View : 30° Projection : Rectilinear Image Reading Distance @ A3 is 20 cm


Data Sources: Photography - BML; Wharf extensions modelled by BML from BECA CAD drawings; Vessel models sourced from www.turbosquid.com and 3dmodels.org

Existing View

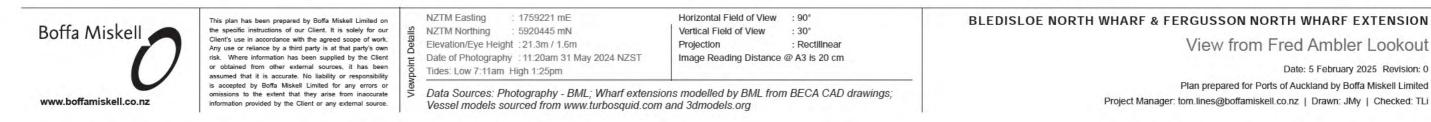
BLEDISLOE NORTH WHARF & FERGUSSON NORTH WHARF EXTENSION

View from Sky Tower Date: 5 February 2025 Revision: 0 Plan prepared for Ports of Auckland by Boffa Miskell Limited Project Manager: tom.lines@boffamiskell.co.nz | Drawn: JMy | Checked: TLi

VS 5C








Existing View

Proposed View (without vessel on Bledisloe North Wharf & Fergusson North Wharf)

View from Fred Ambler Lookout

Date: 5 February 2025 Revision: 0 Plan prepared for Ports of Auckland by Boffa Miskell Limited Project Manager: tom.lines@boffamiskell.co.nz | Drawn: JMy | Checked: TLi








Note: - Cruise: Quantum of the Seas - Multi Cargo: "New Panamax' CMA-CGM-VELA

Proposed View (with Cruise Ship on Bledisloe North Wharf and Multi Cargo Vessel on Fergusson North Wharf)

NZTM Easting 1759221 mE Horizontal Field of View · 90° **BLEDISLOE NORTH WHARF & FERGUSSON NORTH WHARF EXTENSION** This plan has been prepared by Boffa Miskell Limited on Boffa Miskell the specific instructions of our Client. It is solely for our NZTM Northing : 5920445 mN Vertical Field of View : 30° the specific instructions of our Client, it is solely for our Client's use in accordance with the agreed scope of work. Any use or reliance by a third party is at that party's own risk. Where information has been supplied by the Client or obtained from other external sources, it has been assumed that it is accurate. No liability or responsibility Elevation/Eye Height : 21.3m / 1.6m View from Fred Ambler Lookout Projection : Rectilinear Date of Photography : 11:20am 31 May 2024 NZST Image Reading Distance @ A3 is 20 cm Date: 5 February 2025 Revision: 0 Tides: Low 7:11am High 1:25pm s accepted by Boffa Miskell Limited for any errors or missions to the extent that they arise from inaccurate Plan prepared for Ports of Auckland by Boffa Miskell Limited Data Sources: Photography - BML; Wharf extensions modelled by BML from BECA CAD drawings; www.boffamiskell.co.nz Project Manager: tom.lines@boffamiskell.co.nz | Drawn: JMy | Checked: TLi information provided by the Client or any external source. Vessel models sourced from www.turbosquid.com and 3dmodels.org

Existing View

VS 7B





Note: - RORO: Willenius Wilhelmsen Tonsberg - Multi Cargo: "New Panamax' CMA-CGM-VELA

Proposed View (with RORO on Bledisloe North Wharf and Multi Cargo Vessel on Fergusson North Wharf)

Boffa Miskell www.boffamiskell.co.nz

This plan has been prepared by Boffa Miskell Limited on the specific instructions of our Client. It is solely for our the specific instructions of our Client, it is solely for our Client's use in accordance with the agreed scope of work. Any use or reliance by a third party is at that party's own risk. Where information has been supplied by the Client or obtained from other external sources, it has been assumed that it is accurate. No liability or responsibility s accepted by Boffa Miskell Limited for any errors or missions to the extent that they arise from inaccurate information provided by the Client or any external source.

NZTM Easting 1759221 mE NZTM Northing : 5920445 mN Elevation/Eye Height : 21.3m / 1.6m Date of Photography : 11:20am 31 May 2024 NZST Tides: Low 7:11am High 1:25pm


Horizontal Field of View · 90° Vertical Field of View : 30° Projection : Rectilinear Image Reading Distance @ A3 is 20 cm **BLEDISLOE NORTH WHARF & FERGUSSON NORTH WHARF EXTENSION** View from Fred Ambler Lookout

Data Sources: Photography - BML; Wharf extensions modelled by BML from BECA CAD drawings; Vessel models sourced from www.turbosquid.com and 3dmodels.org

Existing View

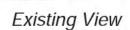
Date: 5 February 2025 Revision: 0 Plan prepared for Ports of Auckland by Boffa Miskell Limited Project Manager: tom.lines@boffamiskell.co.nz | Drawn: JMy | Checked: TLi VS7C





Proposed View (without vessel on Bledisloe North Wharf & Fergusson North Wharf)

This plan has been prepared by Boffa Miskell Limited on the specific instructions of our Client. It is solely for our Client's use in accordance with the agreed scope of work. Any use or reliance by a third party is at that party's own risk. Where information has been supplied by the Client or obtained from other external sources, it has been assumed that it is accurate. No liability or responsibility is accented by Boffs Mickell Limited for any encourse. NZTM Easting 1759835 mE Horizontal Field of View : 90° **BLEDISLOE NORTH WHARF & FERGUSSON NORTH WHARF EXTENSION** Boffa Miskell NZTM Northing : 5920423 mN Vertical Field of View : 30° View from Point Resolution Footbridge Elevation/Eye Height : 9.56m / 1.6m Projection : Rectilinear Image Reading Distance @ A3 is 20 cm Date of Photography : 11:37am 31 May 2024 NZST Date: 5 February 2025 Revision: 0 Tides: Low 7:11am High 1:25pm s accepted by Boffa Miskell Limited for any errors or omissions to the extent that they arise from inaccurate Plan prepared for Ports of Auckland by Boffa Miskell Limited Data Sources: Photography - BML; Wharf extensions modelled by BML from BECA CAD drawings; ₹ www.boffamiskell.co.nz Project Manager: tom.lines@boffamiskell.co.nz | Drawn: JMy | Checked: TLi information provided by the Client or any external source. Vessel models sourced from www.turbosquid.com and 3dmodels.org



VS 10A

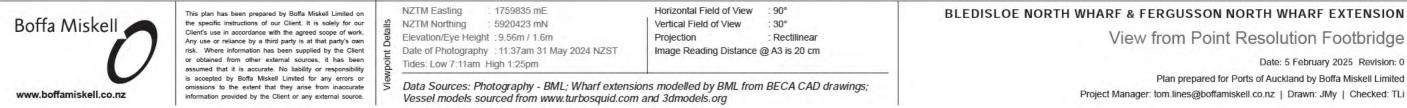


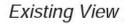


Note: - Cruise: Quantum of the Seas

- Multi Cargo: "New Panamax' CMA-CGM-VELA

Proposed View (with Cruise Ship on Bledisloe North Wharf and Multi Cargo Vessel on Fergusson North Wharf)





View from Point Resolution Footbridge

Date: 5 February 2025 Revision: 0 Plan prepared for Ports of Auckland by Boffa Miskell Limited Project Manager: tom.lines@boffamiskell.co.nz | Drawn: JMy | Checked: TLi **VS 10B**



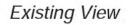


Note: - RORO: Willenius Wilhelmsen Tonsberg

- Multi Cargo: "New Panamax' CMA-CGM-VELA

Proposed View (with RORO on Bledisloe North Wharf and Multi Cargo Vessel on Fergusson North Wharf)

NZTM Easting 1759835 mE Horizontal Field of View : 90° **BLEDISLOE NORTH WHARF & FERGUSSON NORTH WHARF EXTENSION** This plan has been prepared by Boffa Miskell Limited on Boffa Miskell the specific instructions of our Client. It is solely for our NZTM Northing : 5920423 mN Vertical Field of View : 30° Client's use in accordance with the agreed scope of work. Any use or reliance by a third party is at that party's own Elevation/Eye Height : 9.56m / 1.6m View from Point Resolution Footbridge Projection : Rectilinear risk. Where information has been supplied by the Client or obtained from other external sources, it has been assumed that it is accurate. No liability or responsibility Date of Photography : 11:37am 31 May 2024 NZST Image Reading Distance @ A3 is 20 cm Date: 5 February 2025 Revision: 0 Tides: Low 7:11am High 1:25pm s accepted by Boffa Miskell Limited for any errors or omissions to the extent that they arise from inaccurate Plan prepared for Ports of Auckland by Boffa Miskell Limited Data Sources: Photography - BML; Wharf extensions modelled by BML from BECA CAD drawings; Ni€ www.boffamiskell.co.nz Project Manager: tom.lines@boffamiskell.co.nz | Drawn: JMy | Checked: TLi information provided by the Client or any external source. Vessel models sourced from www.turbosquid.com and 3dmodels.org



VS 10C





NZTM Easting 1761413 mE Horizontal Field of View **BLEDISLOE NORTH WHARF & FERGUSSON NORTH WHARF EXTENSION** This plan has been prepared by Boffa Miskell Limited on the specific instructions of our Client. It is solely for our : 90° Boffa Miskell NZTM Northing : 5920073 mN Vertical Field of View : 30° the specific instructions of our Client, it is solely for our Client's use in accordance with the agreed scope of work. Any use or reliance by a third party is at that party's own risk. Where information has been supplied by the Client or obtained from other external sources, it has been assumed that it is accurate. No liability or responsibility View from Paritai Drive (2 of 2) Elevation/Eye Height : 31.6m / 1.6m Projection : Rectilinear Date of Photography : 12:04pm 31 May 2024 NZST Image Reading Distance @ A3 is 20 cm Date: 5 February 2025 Revision: 0 Tides: Low 7:11am High 1:25pm s accepted by Boffa Miskell Limited for any errors or missions to the extent that they arise from inaccurate Plan prepared for Ports of Auckland by Boffa Miskell Limited Data Sources: Photography - BML; Wharf extensions modelled by BML from BECA CAD drawings; ₹ www.boffamiskell.co.nz Project Manager: tom.lines@boffamiskell.co.nz | Drawn: JMy | Checked: TLi information provided by the Client or any external source. Vessel models sourced from www.turbosquid.com and 3dmodels.org

Existing View

Proposed View (without vessel on Bledisloe North Wharf & Fergusson North Wharf)

VS 14A

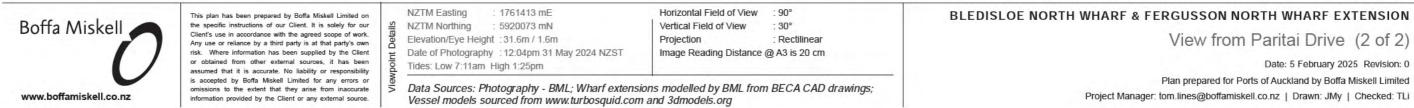




Note: - Cruise: Quantum of the Seas

- Multi Cargo: "New Panamax' CMA-CGM-VELA

Proposed View (with Cruise Ship on Bledisloe North Wharf and Multi Cargo Vessel on Fergusson North Wharf)



Existing View

View from Paritai Drive (2 of 2) Date: 5 February 2025 Revision: 0 Plan prepared for Ports of Auckland by Boffa Miskell Limited

VS 14B

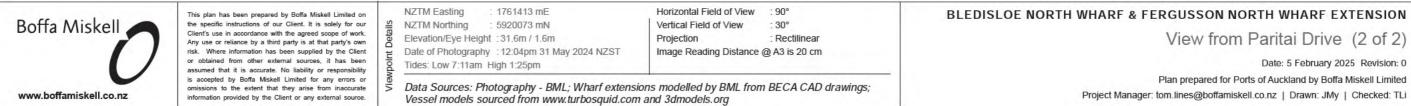




Note: - RORO: Willenius Wilhelmsen Tonsberg

- Multi Cargo: "New Panamax' CMA-CGM-VELA

Proposed View (with RORO on Bledisloe North Wharf and Multi Cargo Vessel on Fergusson North Wharf)



Existing View

View from Paritai Drive (2 of 2) Date: 5 February 2025 Revision: 0

Plan prepared for Ports of Auckland by Boffa Miskell Limited

VS 14C





1761860 mE Horizontal Field of View This plan has been prepared by Boffa Miskell Limited on the specific instructions of our Client. It is solely for our NZTM Easting : 90° **BLEDISLOE NORTH WHARF & FERGUSSON NORTH WHARF EXTENSION** Boffa Miskell NZTM Northing : 5920919 mN Vertical Field of View : 30° the specific instructions or our Client, it is solely for our Client's use in accordance with the agreed scope of work. Any use or reliance by a third party is at that party's own risk. Where information has been supplied by the Client or obtained from other external sources, it has been assumed that it is accurate. No liability or responsibility View from Okahu Bay Wharf Elevation/Eye Height :3.25m / 1.6m Projection : Rectilinear ŏ Date of Photography : 12:21pm 31 May 2024 NZST Image Reading Distance @ A3 is 20 cm oint Date: 5 February 2025 Revision: 0 Tides: Low 7:11am High 1:25pm is accepted by Boffa Miskell Limited for any errors or omissions to the extent that they arise from inaccurate Plan prepared for Ports of Auckland by Boffa Miskell Limited Vie Data Sources: Photography - BML; Wharf extensions modelled by BML from BECA CAD drawings; www.boffamiskell.co.nz Project Manager: tom.lines@boffamiskell.co.nz | Drawn: JMy | Checked: TLi information provided by the Client or any external source. Vessel models sourced from www.turbosquid.com and 3dmodels.org

Existing View

Proposed View (without vessel on Bledisloe North Wharf & Fergusson North Wharf)

VS 16A

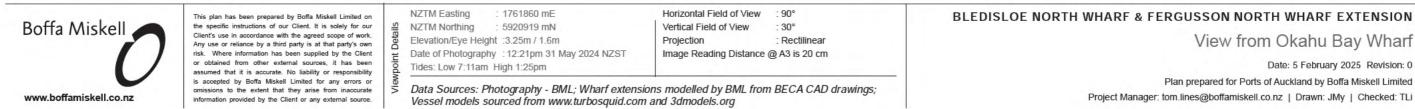




Note: - Cruise: Quantum of the Seas

- Multi Cargo: "New Panamax' CMA-CGM-VELA

Proposed View (with Cruise Ship on Bledisloe North Wharf and Multi Cargo Vessel on Fergusson North Wharf)



Existing View

View from Okahu Bay Wharf

Date: 5 February 2025 Revision: 0 Plan prepared for Ports of Auckland by Boffa Miskell Limited Project Manager: tom.lines@boffamiskell.co.nz | Drawn: JMy | Checked: TLi

VS 16B

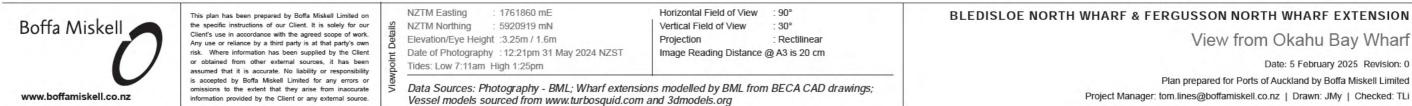




Note: - RORO: Willenius Wilhelmsen Tonsberg

- Multi Cargo: "New Panamax' CMA-CGM-VELA

Proposed View (with RORO on Bledisloe North Wharf and Multi Cargo Vessel on Fergusson North Wharf)



Existing View

View from Okahu Bay Wharf

Date: 5 February 2025 Revision: 0 Plan prepared for Ports of Auckland by Boffa Miskell Limited Project Manager: tom.lines@boffamiskell.co.nz | Drawn: JMy | Checked: TLi **VS 16C**





This plan has been prepared by Boffa Miskell Limited on the specific instructions of our Client. It is solely for our Client's use in accordance with the agreed scope of work. Any use or reliance by a third party is at that party's own risk. Where information has been supplied by the Client or obtained from other external sources, it has been assumed that it is accurate. No liability or responsibility is accepted by Boffa Miskell Limited for any errors or omissions to the extent that they arise from inaccurate information provided by the Client or any external source. NZTM Easting : 1760388 mE Boffa Miskell Vertical Field of View NZTM Northing : 5922826 mN Projection Elevation/Eye Height : 80.1m / 1.6m ð Date of Photography : 1:30pm 17 April 2024 NZST Ħ Tides: Low 8:15am - High 2:27pm ž www.boffamiskell.co.nz

Horizontal Field of View : 90° : 30° : Rectilinear Image Reading Distance @ A3 is 20 cm **BLEDISLOE NORTH WHARF & FERGUSSON NORTH WHARF EXTENSION** View from Mount Victoria

> Date: 5 February 2025 Revision: 0 Plan prepared for Ports of Auckland by Boffa Miskell Limited Project Manager: tom.lines@boffamiskell.co.nz | Drawn: JMy | Checked: TLi

Data Sources: Photography - BML; Wharf extensions modelled by BML from BECA CAD drawings; Vessel models sourced from www.turbosquid.com and 3dmodels.org

Existing View

Proposed View (without vessel on Bledisloe North Wharf & Fergusson North Wharf)

VS 20A





Note: - Cruise: Quantum of the Seas

- Multi Cargo: "New Panamax' CMA-CGM-VELA

Proposed View (with Cruise Ship on Bledisloe North Wharf and Multi Cargo Vessel on Fergusson North Wharf)

Boffa Miskell www.boffamiskell.co.nz

This plan has been prepared by Boffa Miskell Limited on the specific instructions of our Client. It is solely for our the specific instructions of our Client. It is solely for our Client's use in accordance with the agreed scope of work. Any use or reliance by a third party is at that party's own risk. Where information has been supplied by the Client or obtained from other external sources, it has been assumed that it is accurate. No liability or responsibility is accepted by Boffa Miskell Limited for any errors or omissions to the extent that they arise from inaccurate information accurate of the Offant external sources and accurate the Offant external sources actional to the other information of the Offant external sources and the Offant external sources actional to the other the other sources actions of the other than the other the other sources actions of the other than the other the other sources actions of the other than the other than the other the other sources actions of the other than the other the other sources of the other than the other information provided by the Client or any external source.

NZTM Easting 1760388 mE NZTM Northing : 5922826 mN Elevation/Eye Height :80.1m / 1.6m ð Date of Photography : 1:30pm 17 April 2024 NZST Ħ Tides: Low 8:15am - High 2:27pm ž

Horizontal Field of View · 90° Vertical Field of View : 30° Projection : Rectilinear Image Reading Distance @ A3 is 20 cm

Data Sources: Photography - BML; Wharf extensions modelled by BML from BECA CAD drawings; Vessel models sourced from www.turbosquid.com and 3dmodels.org

Date: 5 February 2025 Revision: 0 Plan prepared for Ports of Auckland by Boffa Miskell Limited Project Manager: tom.lines@boffamiskell.co.nz | Drawn: JMy | Checked: TLi

Existing View

BLEDISLOE NORTH WHARF & FERGUSSON NORTH WHARF EXTENSION View from Mount Victoria

VS 20B





Note: - RORO: Willenius Wilhelmsen Tonsberg - Multi Cargo: "New Panamax' CMA-CGM-VELA

Proposed View (with RORO on Bledisloe North Wharf and Multi Cargo Vessel on Fergusson North Wharf)

Boffa Miskell www.boffamiskell.co.nz

This plan has been prepared by Boffa Miskell Limited on the specific instructions of our Client. It is solely for our the specific instructions of our Client. It is solely for our Client's use in accordance with the agreed scope of work. Any use or reliance by a third party is at that party's own risk. Where information has been supplied by the Client or obtained from other external sources, it has been assumed that it is accurate. No liability or responsibility is accepted by Boffa Miskell Limited for any errors or omissions to the extent that they arise from inaccurate information accurate of the Offant entry and the other than the information provided by the Client or any external source.

NZTM Easting 1760388 mE NZTM Northing : 5922826 mN Elevation/Eye Height :80.1m / 1.6m Date of Photography : 1:30pm 17 April 2024 NZST Tides: Low 8:15am - High 2:27pm

ð

Ħ

ž

Horizontal Field of View · 90° Vertical Field of View : 30° Projection : Rectilinear Image Reading Distance @ A3 is 20 cm


Date: 5 February 2025 Revision: 0 Plan prepared for Ports of Auckland by Boffa Miskell Limited Project Manager: tom.lines@boffamiskell.co.nz | Drawn: JMy | Checked: TLi


Data Sources: Photography - BML; Wharf extensions modelled by BML from BECA CAD drawings; Vessel models sourced from www.turbosquid.com and 3dmodels.org

Existing View

BLEDISLOE NORTH WHARF & FERGUSSON NORTH WHARF EXTENSION View from Mount Victoria

VS 20C







NZTM Easting 1760152 mE Horizontal Field of View : 90° **BLEDISLOE NORTH WHARF & FERGUSSON NORTH WHARF EXTENSION** This plan has been prepared by Boffa Miskell Limited on Boffa Miskell NZTM Northing the specific instructions of our Client. It is solely for our : 5922215 mN Vertical Field of View : 30° Client's use in accordance with the agreed scope of work. Any use or reliance by a third party is at that party's own View from Devonport/ Esplanade Carpark Elevation/Eye Height : 2.97m / 1.6m Projection : Rectilinear Date of Photography : 10:35am 18 June 2024 NZST Image Reading Distance @ A3 is 20 cm risk. Where information has been supplied by the Client or obtained from other external sources, it has been assumed that it is accurate. No liability or responsibility Date: 5 February 2025 Revision: 0 Tides: Low 10:15am - High 4:45pm accepted by Boffa Miskell Limited for any errors or missions to the extent that they arise from inaccurate Plan prepared for Ports of Auckland by Boffa Miskell Limited Data Sources: Photography - BML; Wharf extensions modelled by BML from BECA CAD drawings; N www.boffamiskell.co.nz Project Manager: tom.lines@boffamiskell.co.nz | Drawn: JMy | Checked: TLi information provided by the Client or any external source. Vessel models sourced from www.turbosquid.com and 3dmodels.org

Existing View

Proposed View (without vessel on Bledisloe North Wharf & Fergusson North Wharf)

VS 21A

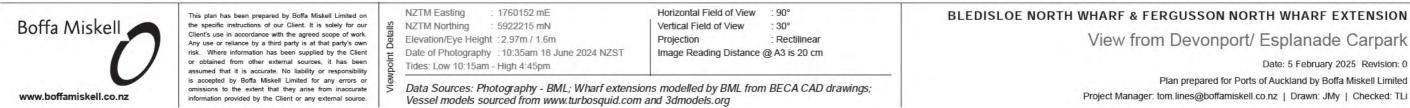




Note: - Cruise: Quantum of the Seas

- Multi Cargo: "New Panamax' CMA-CGM-VELA


Proposed View (with Cruise Ship on Bledisloe North Wharf and Multi Cargo Vessel on Fergusson North Wharf)



Existing View

View from Devonport/ Esplanade Carpark

Date: 5 February 2025 Revision: 0 Plan prepared for Ports of Auckland by Boffa Miskell Limited Project Manager: tom.lines@boffamiskell.co.nz | Drawn: JMy | Checked: TLi **VS 21B**

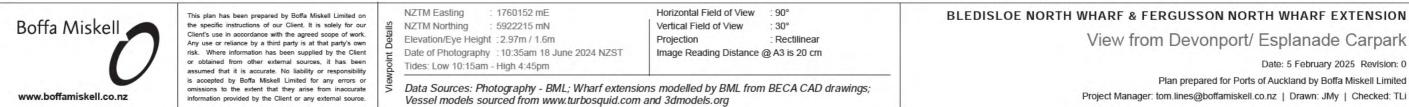




Note: - RORO: Willenius Wilhelmsen Tonsberg

- - Multi Cargo: "New Panamax' CMA-CGM-VELA

Proposed View (with RORO on Bledisloe North Wharf and Multi Cargo Vessel on Fergusson North Wharf)



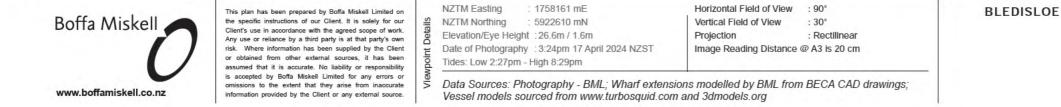
Existing View

View from Devonport/ Esplanade Carpark

Date: 5 February 2025 Revision: 0 Plan prepared for Ports of Auckland by Boffa Miskell Limited Project Manager: tom.lines@boffamiskell.co.nz | Drawn: JMy | Checked: TLi **VS 21C**







BLEDISLOE NORTH WHARF & FERGUSSON NORTH WHARF EXTENSION View from Cyril Bassett VC Lookout

> Date: 5 February 2025 Revision: 0 Plan prepared for Ports of Auckland by Boffa Miskell Limited Project Manager: tom.lines@boffamiskell.co.nz | Drawn: JMy | Checked: TLi

Existing View

Proposed View (without vessel on Bledisloe North Wharf & Fergusson North Wharf)







- Cruise: Quantum of the Seas Note: - Multi Cargo: "New Panamax' CMA-CGM-VELA

Proposed View (with Cruise Ship on Bledisloe North Wharf and Multi Cargo Vessel on Fergusson North Wharf)

Boffa Miskell www.boffamiskell.co.nz

This plan has been prepared by Boffa Miskell Limited on This plan has been prepared by Boffa Miskell Limited on the specific instructions of our Client. It is solely for our Client's use in accordance with the agreed scope of work. Any use or reliance by a third party is at that party's own risk. Where information has been supplied by the Client or obtained from other external sources, it has been assumed that it is accurate. No liability or responsibility is accepted by Boffa Miskell Limited for any errors or omissions to the extern that they arise from inaccurate information provided by the Client or any external source information provided by the Client or any external source.

1758161 mE NZTM Easting NZTM Northing 5922610 mN Elevation/Eye Height : 26.6m / 1.6m Date of Photography : 3:24pm 17 April 2024 NZST Tides: Low 2:27pm - High 8:29pm

Horizontal Field of View · 90° Vertical Field of View : 30° Projection : Rectilinear Image Reading Distance @ A3 is 20 cm

Data Sources: Photography - BML; Wharf extensions modelled by BML from BECA CAD drawings; Vessel models sourced from www.turbosquid.com and 3dmodels.org

Plan prepared for Ports of Auckland by Boffa Miskell Limited Project Manager: tom.lines@boffamiskell.co.nz | Drawn: JMy | Checked: TLi

Existing View

BLEDISLOE NORTH WHARF & FERGUSSON NORTH WHARF EXTENSION

View from Cyril Bassett VC Lookout Date: 5 February 2025 Revision: 0

VS 26B





Note: - RORO: Willenius Wilhelmsen Tonsberg - Multi Cargo: "New Panamax' CMA-CGM-VELA

Proposed View (with RORO on Bledisloe North Wharf and Multi Cargo Vessel on Fergusson North Wharf)

Boffa Miskell www.boffamiskell.co.nz

This plan has been prepared by Boffa Miskell Limited on This plan has been prepared by Boffa Miskell Limited on the specific instructions of our Client. It is solely for our Client's use in accordance with the agreed scope of work. Any use or reliance by a third party is at that party's own risk. Where information has been supplied by the Client or obtained from other external sources, it has been assumed that it is accurate. No liability or responsibility is accepted by Boffa Miskell Limited for any errors or omissions to the extern that they arise from inaccurate information provided by the Client or any external source information provided by the Client or any external source.

1758161 mE NZTM Easting NZTM Northing 5922610 mN Elevation/Eye Height : 26.6m / 1.6m Date of Photography : 3:24pm 17 April 2024 NZST Tides: Low 2:27pm - High 8:29pm

Horizontal Field of View · 90° Vertical Field of View : 30° Projection : Rectilinear Image Reading Distance @ A3 is 20 cm

Data Sources: Photography - BML; Wharf extensions modelled by BML from BECA CAD drawings; Vessel models sourced from www.turbosquid.com and 3dmodels.org

Plan prepared for Ports of Auckland by Boffa Miskell Limited Project Manager: tom.lines@boffamiskell.co.nz | Drawn: JMy | Checked: TLi

Existing View

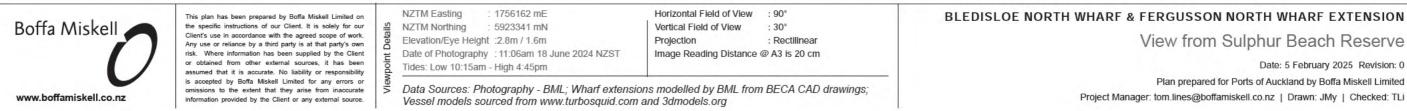
BLEDISLOE NORTH WHARF & FERGUSSON NORTH WHARF EXTENSION

View from Cyril Bassett VC Lookout Date: 5 February 2025 Revision: 0

VS 26C







Existing View

Proposed View (without vessel on Bledisloe North Wharf & Fergusson North Wharf)

View from Sulphur Beach Reserve

Date: 5 February 2025 Revision: 0 Plan prepared for Ports of Auckland by Boffa Miskell Limited Project Manager: tom.lines@boffamiskell.co.nz | Drawn: JMy | Checked: TLi **VS 27A**





Note: - Cruise: Quantum of the Seas

- Multi Cargo: "New Panamax' CMA-CGM-VELA

Proposed View (with Cruise Ship on Bledisloe North Wharf and Multi Cargo Vessel on Fergusson North Wharf)

1756162 mE NZTM Easting Horizontal Field of View : 90° **BLEDISLOE NORTH WHARF & FERGUSSON NORTH WHARF EXTENSION** This plan has been prepared by Boffa Miskell Limited on Boffa Miskell the specific instructions of our Client. It is solely for our NZTM Northing : 5923341 mN Vertical Field of View : 30° Client's use in accordance with the agreed scope of work. Any use or reliance by a third party is at that party's own risk. Where information has been supplied by the Client View from Sulphur Beach Reserve Elevation/Eye Height :2.8m / 1.6m Projection : Rectilinear Date of Photography : 11:06am 18 June 2024 NZST Image Reading Distance @ A3 is 20 cm or obtained from other external sources, it has been assumed that it is accurate. No liability or responsibility Date: 5 February 2025 Revision: 0 Tides: Low 10:15am - High 4:45pm s accepted by Boffa Miskell Limited for any errors or omissions to the extent that they arise from inaccurate Plan prepared for Ports of Auckland by Boffa Miskell Limited Vie Data Sources: Photography - BML; Wharf extensions modelled by BML from BECA CAD drawings; www.boffamiskell.co.nz Project Manager: tom.lines@boffamiskell.co.nz | Drawn: JMy | Checked: TLi information provided by the Client or any external source. Vessel models sourced from www.turbosquid.com and 3dmodels.org

Existing View

VS 27B





Note: - RORO: Willenius Wilhelmsen Tonsberg - Multi Cargo: "New Panamax' CMA-CGM-VELA

Proposed View (with RORO on Bledisloe North Wharf and Multi Cargo Vessel on Fergusson North Wharf)

1756162 mE NZTM Easting Horizontal Field of View : 90° **BLEDISLOE NORTH WHARF & FERGUSSON NORTH WHARF EXTENSION** This plan has been prepared by Boffa Miskell Limited on Boffa Miskell the specific instructions of our Client. It is solely for our NZTM Northing : 5923341 mN Vertical Field of View : 30° Client's use in accordance with the agreed scope of work. Any use or reliance by a third party is at that party's own risk. Where information has been supplied by the Client View from Sulphur Beach Reserve Elevation/Eye Height :2.8m / 1.6m Projection : Rectilinear Date of Photography : 11:06am 18 June 2024 NZST Image Reading Distance @ A3 is 20 cm or obtained from other external sources, it has been assumed that it is accurate. No liability or responsibility Date: 5 February 2025 Revision: 0 Tides: Low 10:15am - High 4:45pm s accepted by Boffa Miskell Limited for any errors or omissions to the extent that they arise from inaccurate Plan prepared for Ports of Auckland by Boffa Miskell Limited Vie Data Sources: Photography - BML; Wharf extensions modelled by BML from BECA CAD drawings; www.boffamiskell.co.nz Project Manager: tom.lines@boffamiskell.co.nz | Drawn: JMy | Checked: TLi information provided by the Client or any external source. Vessel models sourced from www.turbosquid.com and 3dmodels.org

Existing View

VS 27C



Boffa Miskell www.boffamiskell.co.nz This plan has been prepared by Boffa Miskell Limited on the specific instructions of our Client. It is solely for our Client's use in accordance with the agreed scope of work. Any use or reliance by a third party is at that party's own risk. Where information has been supplied by the Client or obtained from other external sources, it has been assumed that it is accurate. No liability or responsibility is accepted by Boffa Miskell Limited for any errors or omissions to the extent that they arise from inaccurate information provided by the Client or any external source.

ŏ

oint

Vie

1757614 mE NZTM Easting NZTM Northing : 5922873 mN Elevation/Eye Height : 2.8m / 1.6m Date of Photography : 12:19pm 21 June 2024 NZST Tides: Low 12:37pm - High 7:08pm

Horizontal Field of View : 40° Vertical Field of View : 25° Projection : NA Image Reading Distance @ A3 is 50 cm

Data Sources: Photography - BML; Wharf extensions modelled by BML from BECA CAD drawings; Vessel models sourced from www.turbosquid.com and 3dmodels.org

Date: 5 February 2025 Revision: 0 Plan prepared for Ports of Auckland by Boffa Miskell Limited Project Manager: tom.lines@boffamiskell.co.nz | Drawn: JMy | Checked: TLi

Existing View

BLEDISLOE NORTH WHARF & FERGUSSON NORTH WHARF EXTENSION

View from Bayswater Ferry

VS 29A



Proposed View (without vessel on Bledisloe North Wharf & Fergusson North Wharf)

Boffa Miskell	
www.boffamiskell.co.nz	

This plan has been prepared by Boffa Miskell Limited on the specific instructions of our Client. It is solely for our Client's use in accordance with the agreed scope of work. Any use or reliance by a third party is at that party's own risk. Where information has been supplied by the Client or obtained from other external sources, it has been assumed that it is accurate. No liability or responsibility is accepted by Boffa Miskell Limited for any errors or omissions to the extent that they arise from inaccurate information provided by the Client or any external source.

-			_
Details	NZTM Easting	: 1757614 mE	
	NZTM Northing	: 5922873 mN	
	Elevation/Eye Heig	ght : 2.8m / 1.6m	
цГ	Date of Photograp	ohy :12:19pm 21 June 2024 NZST	I
poli	Tides: Low 12:37p	om - High 7:08pm	
Viewpoint	Data Sources: F	Photography - BML; Wharf extension	ns

Horizontal Field of View · 40° Vertical Field of View : 25° Projection : NA Image Reading Distance @ A3 is 50 cm

Data Sources: Photography - BML; Wharf extensions modelled by BML from BECA CAD drawings; Vessel models sourced from www.turbosquid.com and 3dmodels.org

BLEDISLOE NORTH WHARF & FERGUSSON NORTH WHARF EXTENSION

View from Bayswater Ferry

Date: 5 February 2025 Revision: 0 Plan prepared for Ports of Auckland by Boffa Miskell Limited Project Manager: tom.lines@boffamiskell.co.nz | Drawn: JMy | Checked: TLi **VS 29B**



Note: - Cruise: Quantum of the Seas - Multi Cargo: "New Panamax' CMA-CGM-VELA

Boffa Miskell www.boffamiskell.co.nz This plan has been prepared by Boffa Miskell Limited on the specific instructions of our Client. It is solely for our Client's use in accordance with the agreed scope of work. Any use or reliance by a third party is at that party's own risk. Where information has been supplied by the Client or obtained from other external sources, it has been assumed that it is accurate. No liability or responsibility is accepted by Boffa Miskell Limited for any errors or omissions to the extent that they arise from inaccurate information provided by the Client or any external source.

Proposed View (with Cruise Ship on Bledisloe North Wharf and Multi Cargo Vessel on Fergusson North Wharf)

NZTM Northing : 5922873 mN Elevation/Eye Height : 2.8m / 1.6m Projection Date of Photography : 12:19pm 21 June 2024 NZST Tides: Low 12:37pm - High 7:08pm

1757614 mE

NZTM Easting

Ni€

Horizontal Field of View · 40° Vertical Field of View : 25° : NA Image Reading Distance @ A3 is 50 cm

Date: 5 February 2025 Revision: 0 Plan prepared for Ports of Auckland by Boffa Miskell Limited Project Manager: tom.lines@boffamiskell.co.nz | Drawn: JMy | Checked: TLi

Data Sources: Photography - BML; Wharf extensions modelled by BML from BECA CAD drawings; Vessel models sourced from www.turbosquid.com and 3dmodels.org

BLEDISLOE NORTH WHARF & FERGUSSON NORTH WHARF EXTENSION

View from Bayswater Ferry

VS 29C



- RORO: Willenius Wilhelmsen Tonsberg Note: - Multi Cargo: "New Panamax' CMA-CGM-VELA

Boffa Miskell www.boffamiskell.co.nz This plan has been prepared by Boffa Miskell Limited on the specific instructions of our Client. It is solely for our Client's use in accordance with the agreed scope of work. Any use or reliance by a third party is at that party's own risk. Where information has been supplied by the Client or obtained from other external sources, it has been assumed that it is accurate. No liability or responsibility is accepted by Boffa Miskell Limited for any errors or omissions to the extent that they arise from inaccurate information provided by the Client or any external source.

Ni€

Proposed View (with RORO on Bledisloe North Wharf and Multi Cargo Vessel on Fergusson North Wharf)

1757614 mE NZTM Easting NZTM Northing : 5922873 mN Elevation/Eye Height : 2.8m / 1.6m Date of Photography : 12:19pm 21 June 2024 NZST Tides: Low 12:37pm - High 7:08pm

Horizontal Field of View · 40° Vertical Field of View : 25° Projection : NA Image Reading Distance @ A3 is 50 cm


Date: 5 February 2025 Revision: 0 Plan prepared for Ports of Auckland by Boffa Miskell Limited Project Manager: tom.lines@boffamiskell.co.nz | Drawn: JMy | Checked: TLi

Data Sources: Photography - BML; Wharf extensions modelled by BML from BECA CAD drawings; Vessel models sourced from www.turbosquid.com and 3dmodels.org

BLEDISLOE NORTH WHARF & FERGUSSON NORTH WHARF EXTENSION

View from Bayswater Ferry

VS 29D



Boffa Miskell www.boffamiskell.co.nz This plan has been prepared by Boffa Miskell Limited on the specific instructions of our Client. It is solely for our Client's use in accordance with the agreed scope of work. Any use or reliance by a third party is at that party's own risk. Where information has been supplied by the Client or obtained from other external sources, it has been assumed that it is accurate. No liability or responsibility is accepted by Boffa Miskell Limited for any errors or omissions to the extent that they arise from inaccurate information provided by the Client or any external source.

ŏ

oint

Vie

NZTM Easting 1760000 mE NZTM Northing : 5922023 mN Elevation/Eye Height :2.94m / 1.6m Date of Photography : 1:16pm 21 June 2024 NZST Tides: Low 12:37pm - High 7:08pm

Horizontal Field of View : 40° Vertical Field of View : 25° Projection : NA Image Reading Distance @ A3 is 50 cm

Data Sources: Photography - BML; Wharf extensions modelled by BML from BECA CAD drawings; Vessel models sourced from www.turbosquid.com and 3dmodels.org


Date: 5 February 2025 Revision: 0 Plan prepared for Ports of Auckland by Boffa Miskell Limited Project Manager: tom.lines@boffamiskell.co.nz | Drawn: JMy | Checked: TLi

Existing View

BLEDISLOE NORTH WHARF & FERGUSSON NORTH WHARF EXTENSION

View from Devonport Ferry

VS 30A



Proposed View (without vessel on Bledisloe North Wharf & Fergusson North Wharf)

Boffa Miskell www.boffamiskell.co.nz

This plan has been prepared by Boffa Miskell Limited on the specific instructions of our Client. It is solely for our the specific instructions of our Client. It is solely for our Client's use in accordance with the agreed scope of work. Any use or reliance by a third party is at that party's own risk. Where information has been supplied by the Client or obtained from other external sources, it has been assumed that it is accurate. No liability or responsibility is accepted by Boffa Miskel Limited for any errors or omissions to the extent that they arise from inaccurate informative arms in the Olicate arms actional entern and the Olicate arms and the parts of the source and the output of the Olicate arms actional the parts of the output of the Olicate arms actional the parts of the output of the Olicate arms actional the parts of the output of the Olicate arms actional the parts of the output of the output of the parts of the output of the parts of the output of the outpu information provided by the Client or any external source.

NZTM Easting

Vie

NZTM Northing

Elevation/Eye Height :2.94m / 1.6m

1760000 mE

: 5922023 mN

Date of Photography : 1:16pm 21 June 2024 NZST

Tides: Low 12:37pm - High 7:08pm Data Sources: Photography - BML; Wharf extensions modelled by BML from BECA CAD drawings; Vessel models sourced from www.turbosquid.com and 3dmodels.org

Horizontal Field of View

Image Reading Distance @ A3 is 50 cm

Vertical Field of View

Projection

· 40°

: 25°

: NA

Date: 5 February 2025 Revision: 0 Plan prepared for Ports of Auckland by Boffa Miskell Limited Project Manager: tom.lines@boffamiskell.co.nz | Drawn: JMy | Checked: TLi

BLEDISLOE NORTH WHARF & FERGUSSON NORTH WHARF EXTENSION

View from Devonport Ferry

VS 30B



- Multi Cargo: "New Panamax' CMA-CGM-VELA

Proposed View (with Cruise Ship on Bledisloe North Wharf and Multi Cargo Vessel on Fergusson North Wharf)

· 40°

: 25°

: NA

Boffa Miskell www.boffamiskell.co.nz This plan has been prepared by Boffa Miskell Limited on the specific instructions of our Client. It is solely for our Client's use in accordance with the agreed scope of work. Any use or reliance by a third party is at that party's own risk. Where information has been supplied by the Client or obtained from other external sources, it has been assumed that it is accurate. No liability or responsibility is presented by Deffs third! Listent of the sources is accepted by Boffa Miskell Limited for any errors or omissions to the extent that they arise from inaccurate information provided by the Client or any external source.

NZTM Easting

₹

NZTM Northing

Elevation/Eye Height :2.94m / 1.6m

1760000 mE

: 5922023 mN

Date of Photography : 1:16pm 21 June 2024 NZST

Tides: Low 12:37pm - High 7:08pm Data Sources: Photography - BML; Wharf extensions modelled by BML from BECA CAD drawings; Vessel models sourced from www.turbosquid.com and 3dmodels.org

Horizontal Field of View

Image Reading Distance @ A3 is 50 cm

Vertical Field of View

Projection

Date: 5 February 2025 Revision: 0 Plan prepared for Ports of Auckland by Boffa Miskell Limited Project Manager: tom.lines@boffamiskell.co.nz | Drawn: JMy | Checked: TLi

BLEDISLOE NORTH WHARF & FERGUSSON NORTH WHARF EXTENSION

View from Devonport Ferry

VS 30C



- Multi Cargo: "New Panamax' CMA-CGM-VELA

Proposed View (with RORO on Bledisloe North Wharf and Multi Cargo Vessel on Fergusson North Wharf)

Boffa Miskell www.boffamiskell.co.nz This plan has been prepared by Boffa Miskell Limited on the specific instructions of our Client. It is solely for our Client's use in accordance with the agreed scope of work. Any use or reliance by a third party is at that party's own risk. Where information has been supplied by the Client or obtained from other external sources, it has been assumed that it is accurate. No liability or responsibility is accepted by Boffa Miskell Limited for any errors or omissions to the extent that they arise from inaccurate information provided by the Client or any external source.

NZTM Easting

Vie

NZTM Northing

Elevation/Eye Height :2.94m / 1.6m

Tides: Low 12:37pm - High 7:08pm

1760000 mE

: 5922023 mN

Date of Photography : 1:16pm 21 June 2024 NZST

Data Sources: Photography - BML; Wharf extensions modelled by BML from BECA CAD drawings; Vessel models sourced from www.turbosquid.com and 3dmodels.org

Projection

Horizontal Field of View

Image Reading Distance @ A3 is 50 cm

Vertical Field of View

· 40°

: 25°

: NA

Date: 5 February 2025 Revision: 0 Plan prepared for Ports of Auckland by Boffa Miskell Limited Project Manager: tom.lines@boffamiskell.co.nz | Drawn: JMy | Checked: TLi

BLEDISLOE NORTH WHARF & FERGUSSON NORTH WHARF EXTENSION

View from Devonport Ferry

VS 30D